## Cabinet Report Appendix 7 CALDERDALE LOCAL PLAN

**CHANGES TO THE LOCAL PLAN POLICIES MAP SD02** 

**RESULTING FROM MAIN MODIFICATIONS TO SD01.1 & SD01.2** 

**Calderdale Metropolitan Borough Council** 

2022







## CALDERDALE LOCAL PLAN

CHANGES TO THE LOCAL PLAN POLICIES MAP SD02
RESULTING FROM MAIN MODIFICATIONS TO SD01.1 & SD01.2

Calderdale Metropolitan Borough Council 2022







This document shows the changes to the Policies Map arising from the Main Modifications to SD01.1 and SD01.2.

The document is structured by Local Plan Area, followed by any modifications which result in changes to designations affecting more than one Local Plan Area.

The order of the document is as follows:

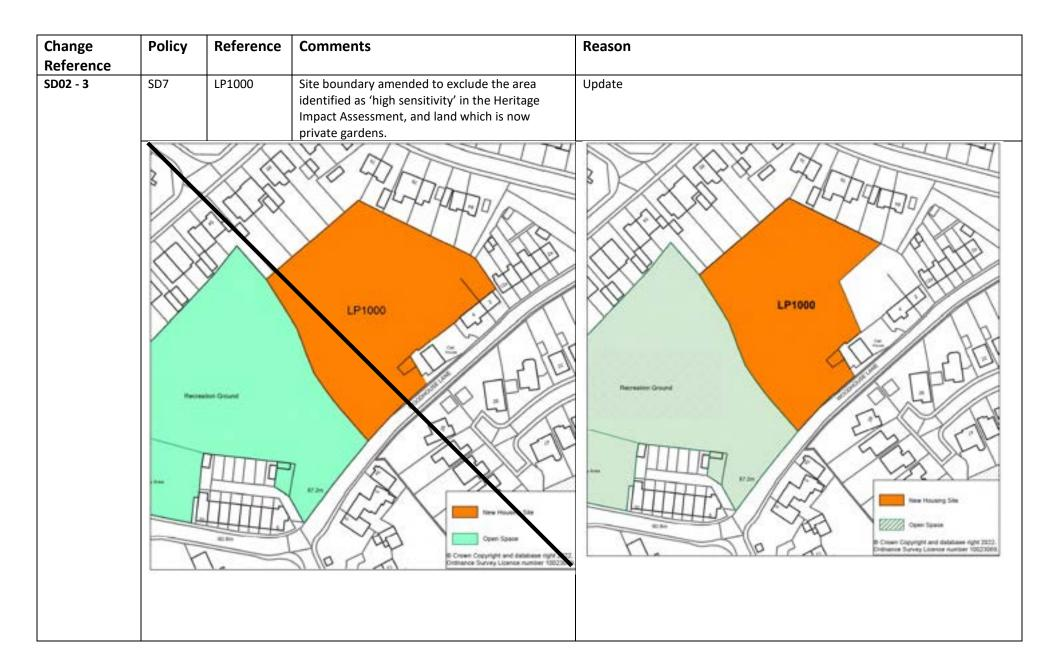
- 1. Brighouse
- 2. Elland
- 3. Halifax
- 4. Hebden Bridge
- 5. Mytholmroyd
- 6. Northowram and Shelf
- 7. Ripponden
- 8. Sowerby Bridge
- 9. Todmorden
- 10. Changes to Designations that cover more than one Local Plan Area

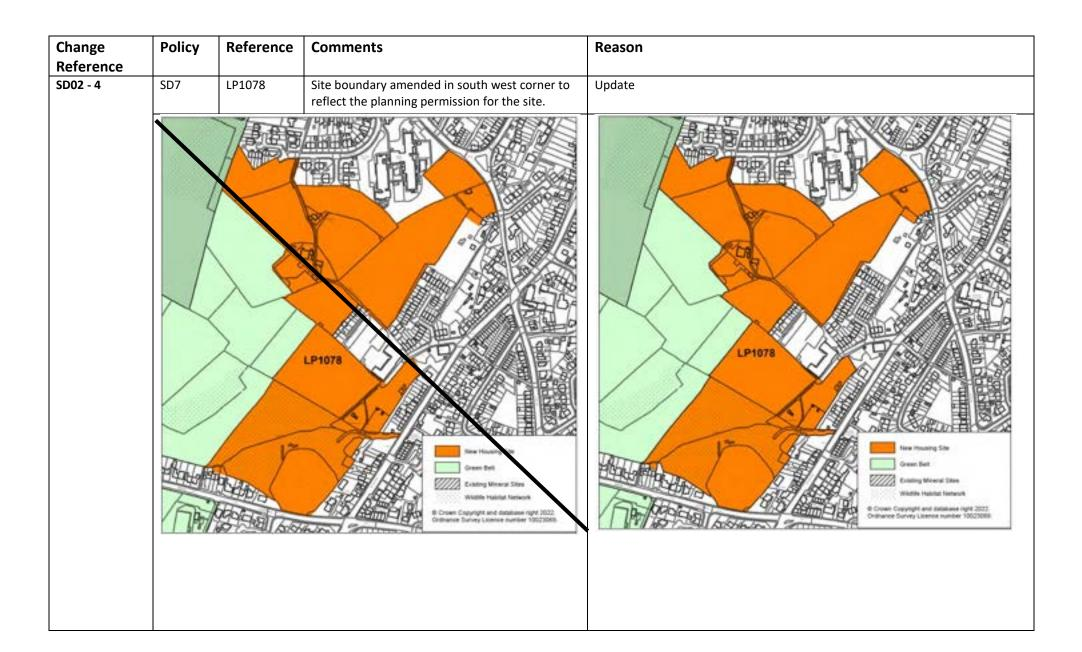
Please note the Policies Map comprises many designations and allocations. Showing all of these on the maps below can make it difficult to clearly identify the proposed modifications. Therefore to ensure modifications to sites or designations can be easily identified, not all the designations are necessarily included.

## 1. Brighouse Local Plan Area

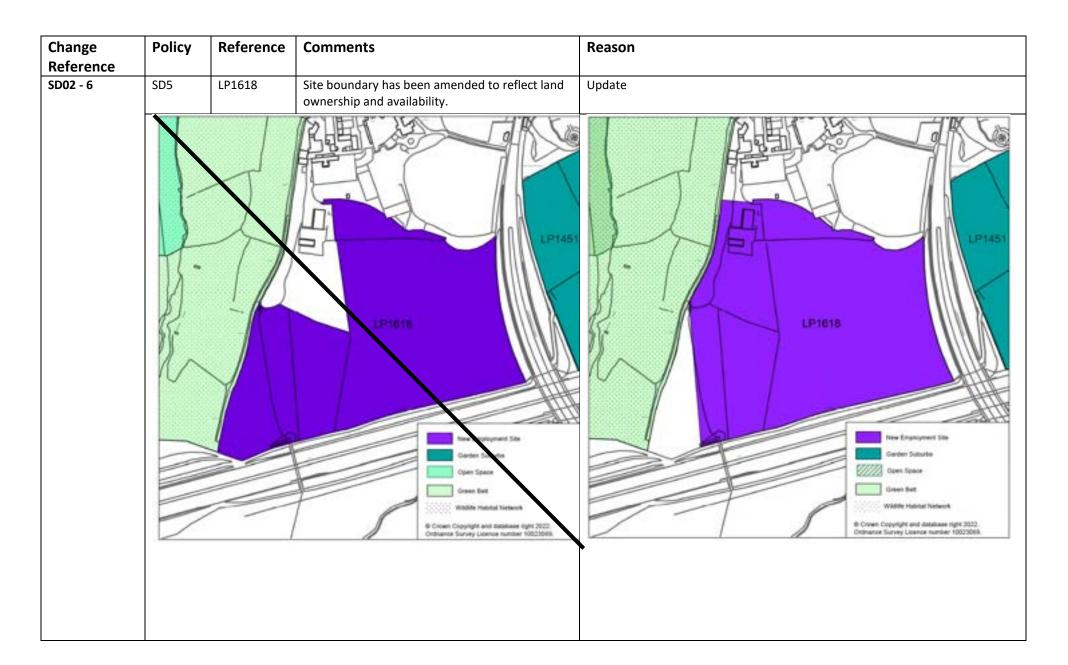
Change Reference	Policy	Reference	Comments	Reason
SD02 - 1	SD5, SD6	LP0032	Proposed allocation and area of PEA changed from New Employment Site to New Mixed Use Site	To ensure clarification and effectiveness in the application of Policy SD6.
	EE1	Primary Employment Area	Removal of land from Primary Employment Area to ensure no overlap of the New Mixed Use allocation and PEA.	To ensure clarification and effectiveness in the applications of Policy EE1.
		P1110 LP164B	PROSE OF Expringment States of the Committee of Total Continues from the Continues from t	LP1018  LP1018  LP1018  Internal Use Site  Anne Employment Area  Primary Employment Area  Primary Employment Area  (Common Copyright and distance right 2002)  Continues Situacy Library Libra

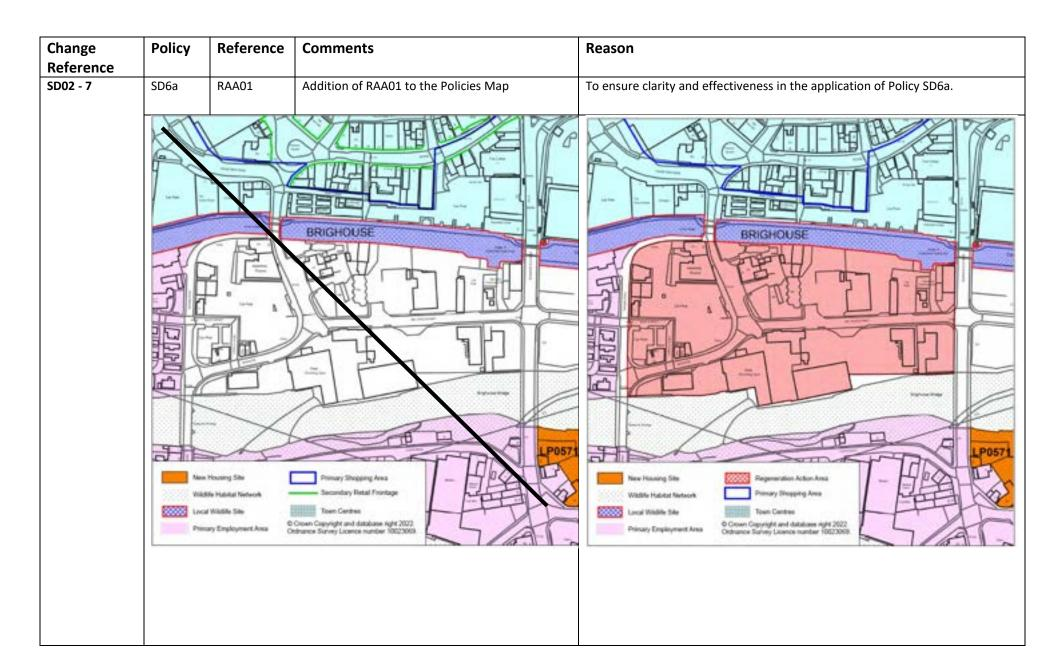
Change Reference	Policy	Reference	Comments	Reason
SD02 - 2	SD6, SD7	LP0771	Proposed allocation changed from New Mixed Use Site to New Housing Site	To ensure clarification and effectiveness in the application of Policy SD7.
	RT1	Retail Hierarchy	Addition of Bailiff Bridge Local Centre to the Policies Map.	To ensure clarification and effectiveness in the application of the suite of Retailing and Town Centre policies.
			Person Stopper and distribute right 2000 distribute file and the second stopper and and the se	Tone Curdoss  New Housing Side  Construct Microsom  Onew Bull  Observe State  Observed States  Observed States  Privacy Employment Process  Observed States  Ob





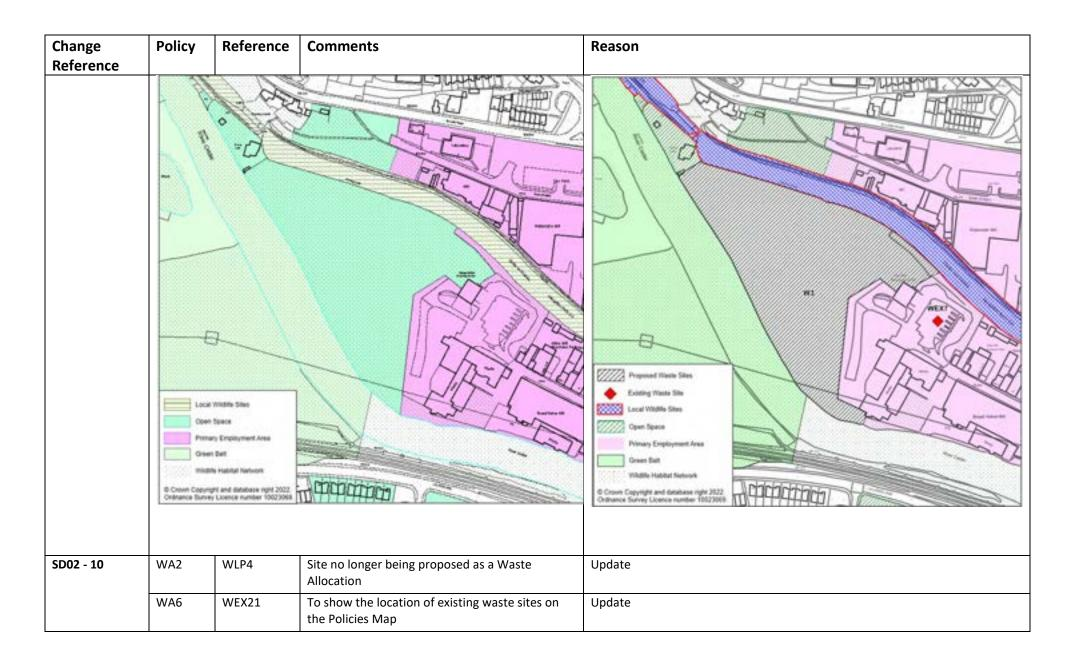
Change	Policy	Reference	Comments	Reason
Reference SD02 - 5	SD5	LP1469	Site boundary amended to remove land from private gardens to the north, and extend to the east to enable site access.	Update
	GN6 – Open Space	B7-01 Lillands Lands, Brighouse.	Removal of Open Space site B7-01 to the north of LP1469, as the site is built out.	Update
			ILP1489  ILP1489  IN INCOME AND	LP1469  LP1469  LP1469  It 3 as  Name Housing fille Copen Space  Widdle Fracket Referent  Copen Space  Widdl

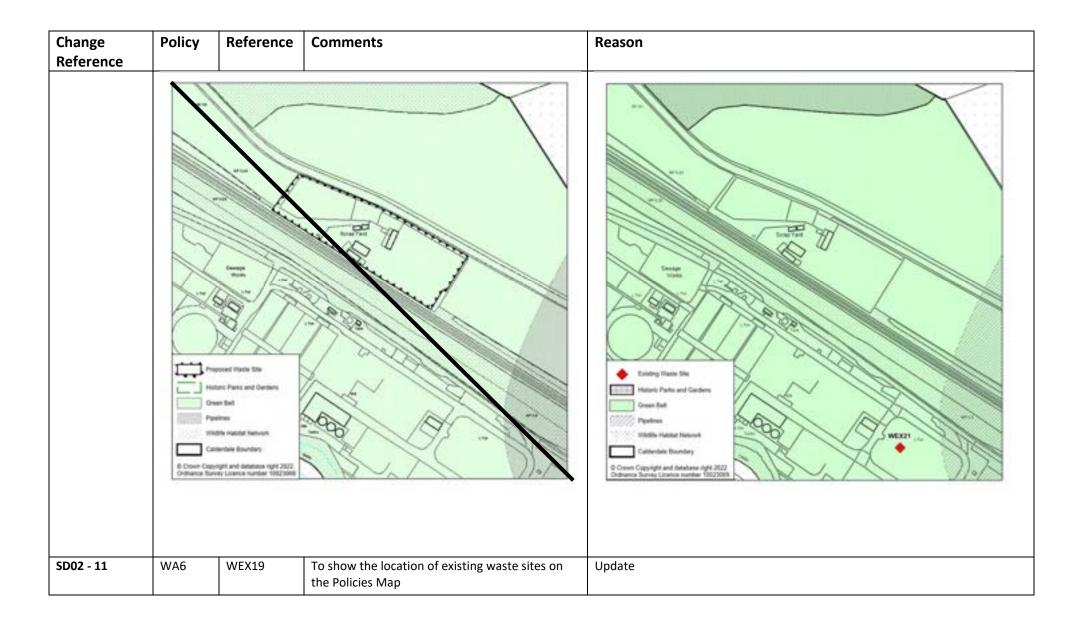




Change Reference	Policy	Reference	Comments	Reason
SD02 - 8	RT2	Shopping Frontages	Removal of the Primary and Secondary Frontages designation in Brighouse Town Centre.	As a consequence of Main Modification to Policy RT2.
	@ Crown Ca Ordnarca S	The Control of the Co		Primary Tradal Francisco Bercurdosy Mical Provincia Bercurdosy Comment Control Bercurdos Grown Loment SCICISBO

Change Reference	Policy	Reference	Comments	Reason
SD02 - 9	WA2	W3	Proposed Waste Allocation	Update
	WA2	W3	Removal of Public Open Space area to ensure no overlap with Waste allocation and Open Space	Update
	WA2	W3	Removal of land from Primary Employment Area to ensure no overlap of the Waste allocation allocation and PEA.	Update
	WA6	WEX7	To show the location of existing waste sites on the Policies Map	Update





Change Reference	Policy	Reference	Comments	Reason
				Existing Visuals Size  Now Employment like  On the Brain Area  Primary Employment Area  Wildlin-Haldad Namont  8 Chown Copyright and debaloses right 2022  Ordinance Survey Lasance resides 19023998
SD02 - 12	WA6	WEX23	To show the location of existing waste sites on the Policies Map	Update

Change Reference	Policy	Reference	Comments	Reason
				Corravant Plan  Existing Visuals Site  Existing Minural Sites  Corpor Spare  Girsen Spare  Girsen Spare  Corpor Sp
SD02 - 13	MS5	MLP7	To show the location of mineral allocations on the Policies Map	Update

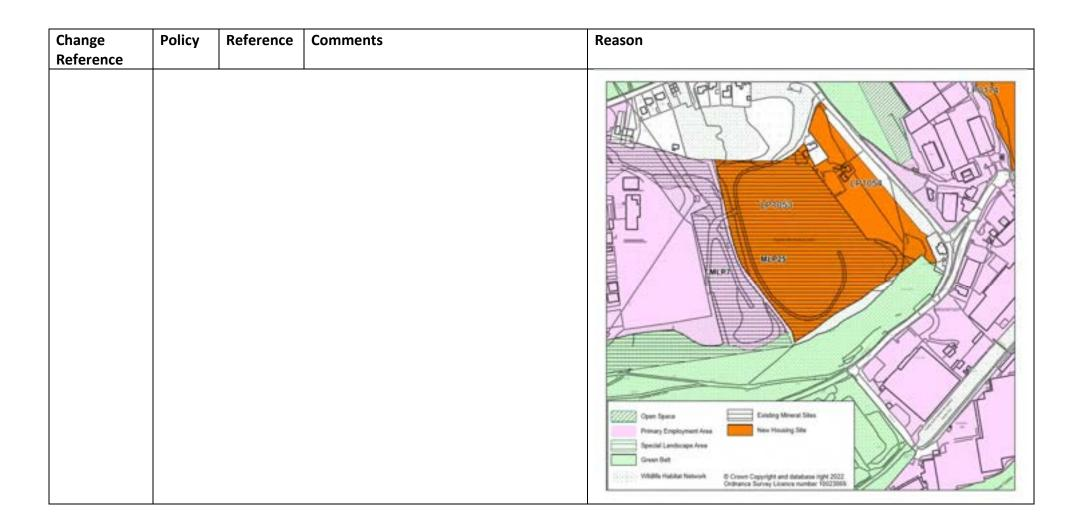
Change Reference	Policy	Reference	Comments	Reason
				Princey Employment Area  Ciper Signor  Special Landscape Area  Ciper Signor  Grave Stat  Titlidia Hebbal Nateuria  Cipirana Survey License number \$10,2500
SD02 - 14	MS5	MLP8	To show the location of mineral allocations on the Policies Map	Update

Change Reference	Policy	Reference	Comments	Reason
				Open Space  Copen Space  Existing Mineral State  Propriete  Grant Ball  Vitibile Habital National.  Outboards Surray License aurelies (1002)2003
SD02 - 15	MS5	MLP10	To show the location of mineral allocations on the Policies Map	Update

Change Reference	Policy	Reference	Comments	Reason
				Open Space  Chandrad Sizes  Chandrad Fallow  Chandrad Fal
SD02 - 16	MS5	MLP18	To show the location of mineral allocations on the Policies Map	Update

Change Reference	Policy	Reference	Comments	Reason
				Cover Tiperos  Phrany Elegisyment Avea  Circent Bull  Wildlin Halduit Natural  O'Cover Spring Lizeros number (Int 2006)
SD02 - 17	MS5	MLP19	To show the location of mineral allocations on the Policies Map	Update

Change Reference	Policy	Reference	Comments	Reason
Reference				Exhibiting Mineral Stees Open Space Histories Parks and Gardens Histories Parks and Gardens Survey License sturies (59),2500
SD02 - 18	MS5	MLP25	To show the location of mineral allocations on the Policies Map	Update



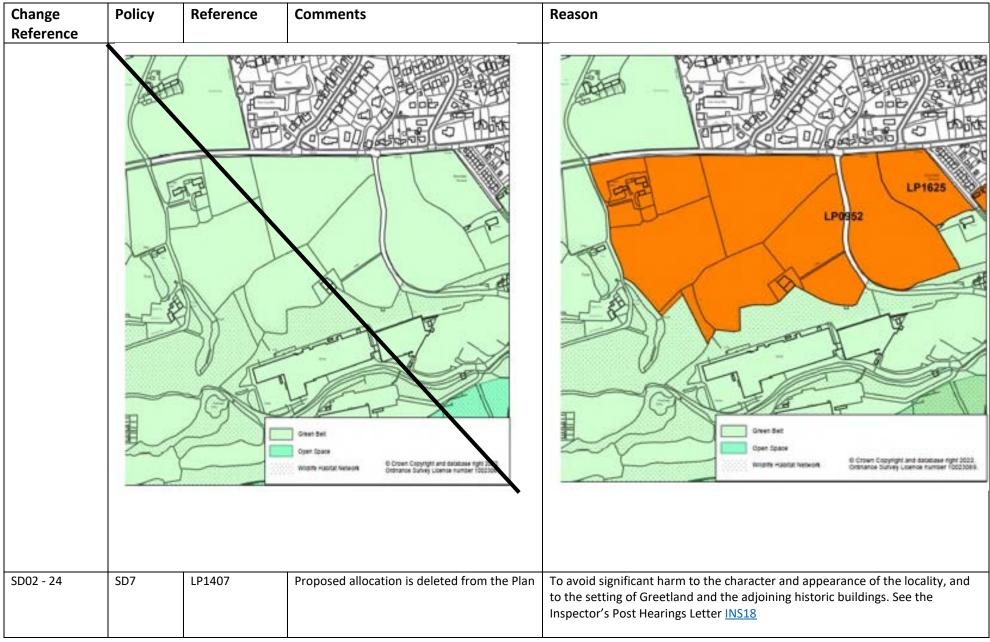
## 2. Elland Local Plan Area

Change	Policy	Reference	Comments	Reason
Reference SD02 - 19	SD5	LP0059	Site boundary amended to reflect planning permission to the north.	Update
	EE1	Primary Employment Area	PEA has extended to the south to reflect the planning permission	To ensure clarity and effectiveness of the application of Policy EE1.
		Diame.	Modical Conne.  Modical Conne.  MS  MS  MS  New Employee (Six  Primary Employee Micros  © Crown Copyright and distribute right CO22. Onlivance Survey Livence marrier TOCS No.	LP0059  LP0059  MS  82.8m  Fil Rob Dise  Press Employment Side  Press Employment Area  O Crown Copyright and distables right 2022  Olidance Survey License number 1920308
SD02 - 20	SD7	LP0065	Amended boundary reflect updates to the most recent OS base map (March 2021), resulting in minor modifications to site area.	Update

Change Reference	Policy	Reference	Comments	Reason
Neterence			WEST VALE LP0065  13 A Newway 100  Open to No.  Type Common  William Halitat Transact  9 Crawn Copyright and Statistics open 20 Common Survey 1 American manifer 19023000	WEST VALE LP0065    New House, Size   Open Space   Total Centered   Total
SD02 - 21	SD7	LP0075	Proposed allocation is deleted from the Plan	This site has been removed from the Local Plan to ensure that no harm is caused to the character and appearance of Stainland Conservation Area. See the Council's Matter 17 Hearing Statement HS17.1

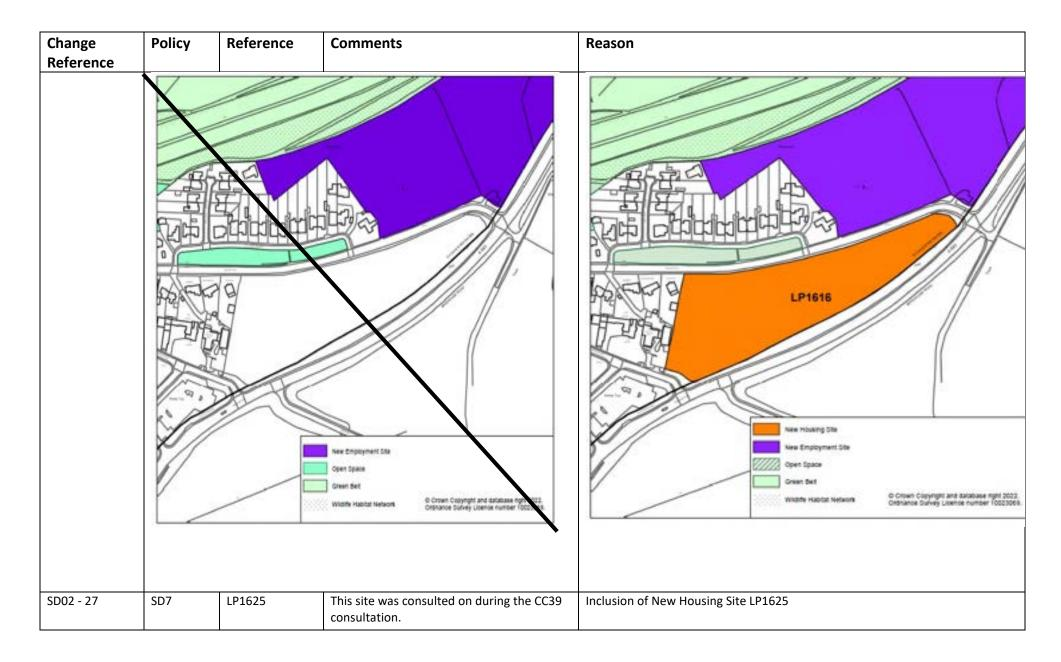
Change	Policy	Reference	Comments	Reason
Reference	GB1	LP0075	Reinstate Green Belt to North West and South East of site. Main Modification is detailed in SD01.2 Table 2 Housing Allocations Elland. Original Green Belt deletions GBD292 and GBD320 are detailed in Schedule of Minor Boundary Changes to Green Belt Document 2020 (CC48).	LP0075 not taken forward in Local Plan.
	Consent Open St		El Sun State  Control Control  Control Control  Control Control  C	Clayer Space  Conservation: Area  Conservation
SD02 - 22	SD7	LP0177	This site was consulted on during the CC39 consultation.	Inclusion of New Housing Site LP0177

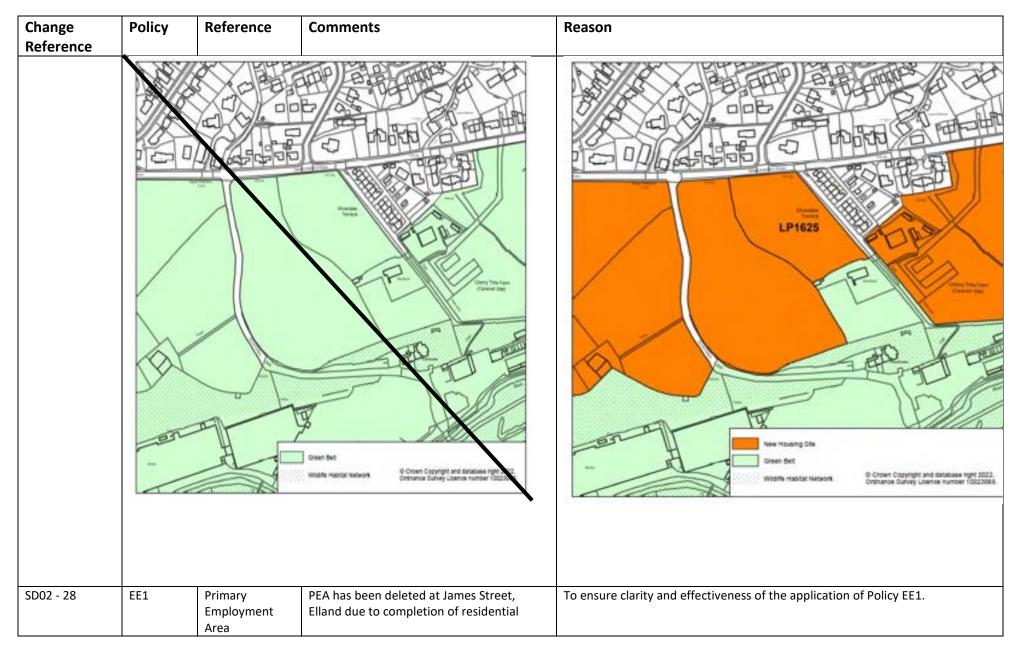
Change Reference	Policy	Reference	Comments	Reason
		TO STATE OF THE PARTY OF THE PA		New Processing Site  Open Space  Orsee Ball  Visidits Halitat Network  Octoon Copyright and distalware right 7022006
SD02 - 23	SD7	LP0952	This site was consulted on during the CC39 consultation.	Inclusion of New Housing Site LP0952



Change Reference	Policy	Reference	Comments	Reason
Reference	GB1	LP1407	Reinstate Green Belt to N and S of Ravenswood Farm. Main Modification is detailed in SD01.2 Table 2 Housing Allocations Elland and Green Belt Addition in Further Changes to Schedule of Minor Boundary Changes to Green Belt Document May 2022 (CC48.2).	LP1407 not taken forward in Local Plan.
	PER GRE	Total	New Product Site  Widdle Hated News  Orleans Survey Literce number (SEX)	PER GREETLAND  153.0es pools 7073  Tank  Walifus Visionia Technology  Concent House  Concent Hou
SD02 - 25	SD7	LP1567	This site was consulted on during the CC39 consultation.	Inclusion of New Housing Site LP1567

Change Reference	Policy	Reference	Comments	Reason
Reference	EE1	Primary Employment Area	A small area of PEA has been deleted to ensure that that there is no overlap between PEA and LP1567.	To ensure effectiveness of the application of policies SD7 and EE1.
		Employment Anna Seit Hisbital Network		Open Space Primary Employment Area Graves But Violidity Hobidat Network © Consor Capyright and database hight 2002 Orinance Survey Leance number 100/05/09  LP1567
SD02 - 26	SD7	LP1616	This site was consulted on during the CC39 consultation.	Inclusion of New Housing Site LP1616.





Change Reference	Policy	Reference	Comments	Reason
Reference			development. This is a deletion of 0.11ha of PEA.	
	© Crown Copyrige Ordinance Survey	Employment Anna Harri distribution (CVI 2022) Local Control Control Local Control Control Local Cont		Pricary Employment Area  O Chiese Cognitive and distance report 2022 Octioners Survey Laterce Norther 1002000
SD02 - 29	RT2	Shopping Frontages	Removal of the Primary and Secondary Frontages designation in Elland Town Centre.	As a consequence of Main Modification to Policy RT2.

Change Reference	Policy	Reference	Comments	Reason
	Second Second	Windle Frontage day Portal Frontage that distances right 2012 Listence number 10021000		Privaty Read Foreign  Transcript Plated Foreign  Transcript Lacros murder 17000056
SD02 - 30	GN6 – Open Space	New-65 Allotments/Sma II Holdings	Removal of Northern part of Open Space designation where site has been built out with dwellings.	Update

Change Reference	Policy	Reference	Comments	Reason
		Land off Mill Lane, Hollywell Green		
	Committee of	Tra Sancia Sanci	Testes  Stanted  We  Stanted  We  Stanted  We  Stanted  S	STATION SCAD  STATION SCAD  STATION SCAD  Committee Medification  Open Space Medification  Open Space Medification  Will  Standard  Will  Will
SD02 - 31	WA2	W2	Proposed Waste Allocation	Update

Change Reference	Policy	Reference	Comments	Reason
Nerer enec	SD5	LP1223	Site is deleted as a New Employment Site	Update
	Primary VMdNs I	playment Site Employment Area Makket Namourk and database right 25222 Asserse markler 1002/3006		Princery Employment Area  Wildlife Haldach National  O Chrismic Capyright and distribution injet (2022) Combiners Sturring Listonics manded 100(2000)
SD02 - 32	WA2	WLP3	Site no longer proposed as a waste allocation	Update

Change Reference	Policy	Reference	Comments	Reason
	Open 1 Green Linets Linets Width			Examing Visida Site Open Signary Open Signar
SD02 - 33	WA6	WEX5	To show the location of existing waste sites on the Policies Map	Update

Change Reference	Policy	Reference	Comments	Reason
				Patring Wieter Ste.  Unitable Land Spring Landscape Aires Wildlife Habitus Habitus Survey Licence number (1002)588
SD02 - 34	WA6	WEX6	To show the location of existing waste sites on the Policies Map	Update

Change Reference	Policy	Reference	Comments	Reason
				Printings Englishymout Area  Open Tissues  Orient Date  Visibility Hardet Mediculus  8 Channe Cappylight and Antidense right 2023  Orientation Survey (Licentee Antiden 1902)2058
SD02 - 35	WA6	WEX13	To show the location of existing waste sites on the Policies Map	Update

Change Reference	Policy	Reference	Comments	Reason
				Estating Visals Site  New Employment Site  Plany Employment Ave  Grant End  Viside Habitat Nations  Grant Side  Connect Copyright and detailess right 2520  Grant Side  Connect Survey Licenses node 9523956
SD02 - 36	MS5	MLP1	To show the location of mineral allocations on the Policies Map	Update

Change Reference	Policy	Reference	Comments	Reason
Reference				Eukiding Mineral Sites Prismay Employment Area  Open Space Unstable Land Orane Bell Widdle Habitat Notheast  © Cross Correy Litance Invited (502298)
SD02 - 37	MS5	MLP3	To show the location of mineral allocations on the Policies Map	Update

Change Reference	Policy	Reference	Comments	Reason
				TESTICIS  MEPS  REPART  Reserved States  Covern Bold  Wildlife Habitat Network  Orderes States  Orderes States
SD02 - 38	MS5	MLP4	To show the location of mineral allocations on the Policies Map	Update

Change Reference	Policy	Reference	Comments	Reason
				Cyen Space Unstable National Widdle Habiter National Widdle Habiter National  Cream Edit  Widdle Habiter National  Common Capprings and database right 2022 (Indhance Survey Usernor fruittee 1902:300)
SD02 - 39	MS5	MLP24	To show the location of mineral allocations on the Policies Map	Update

Change Reference	Policy	Reference	Comments	Reason
				Customy Minorial States  Control Landings Area  Green Bell  Wildlife Haldhart Netroich  St. Crisco Copyright and databases right 35322  Childrens Storary Literior number (50)2.2663
SD02 - 40	MS5	MLP28	To show the location of mineral allocations on the Policies Map	Update

Change	Policy Reference	Comments	Reason
Reference			Eshiding Mineral Stree  Special Lenducage Area Garsen Ball  Wildlife Haliklat Michanis  Gi Coisen Copyright and Statehouse right 2522  Ordinance Survey Licence comber 1902/2009

## 3. Halifax Local Plan Area

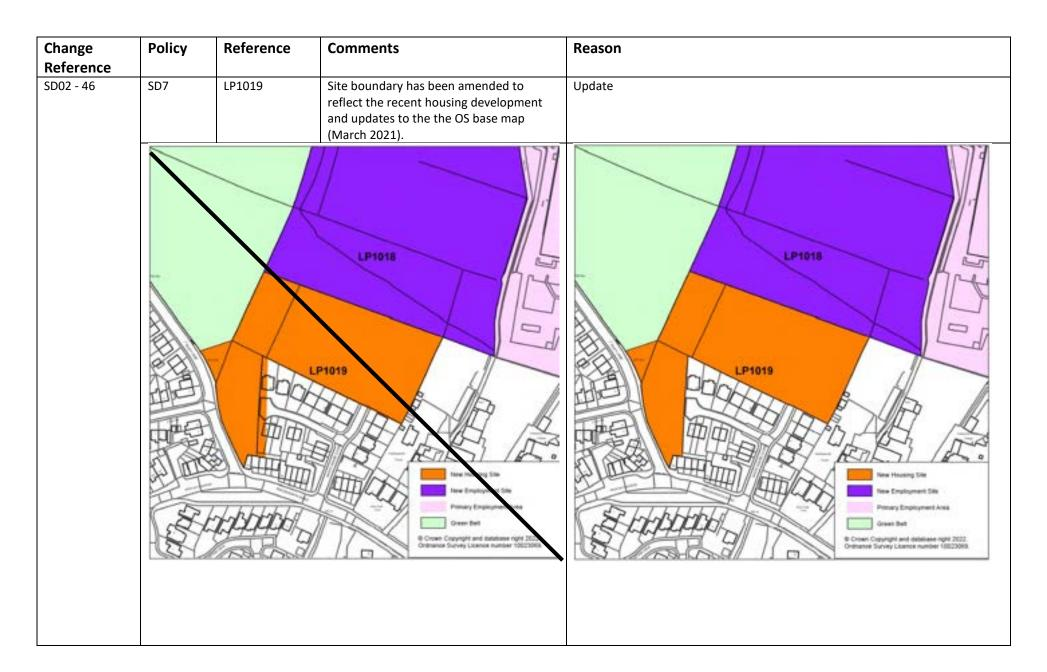
Change	Policy	Reference	Comments	Reason
Reference SD02 - 41	SD7	LP0397	Proposed allocation is deleted from the Plan	This site has been removed from the Local Plan, due to suitability and deliverability issues in relation to site access. See the Inspector's Post Hearings Letter INS28.
	GN6	22-12	Reinstatement of Open Space	The housing allocation has been removed from the Plan. The site reverts to part Open Space designation and part white (unallocated/undesignated) land.
	GN8	LGS26	Removal of garden area of 52 Central Park, Well Head, Halifax HX1 2BT.	Update.
			The Property State Contract Springs London marker 1900.	Land Oreen Space  Conservation Ages  27 Open Space  Oncert Survey Lander Marketer right 2022 Orienters Survey Lander Marketer right 2022 Orienters Survey Lander Marketer Mark

Change	Policy	Reference	Comments	Reason
Reference				
SD02 - 42	SD7	LP0759	The boundary has been amended slightly	Update.
			to remove land within adjacent gardens.	
		POTSS	Here immuning 19 Whiteline National General Built.  6 Comment Dark Licenses Humaning 100250000	LP0759  LP0759  Inter Nounting Site  Site of the Control of the Co

Change	Policy	Reference	Comments	Reason
Change Reference SD02 - 43	Policy SD5	Reference LP0805	Amended boundary reflect updates to the most recent OS base map (March 2021), resulting in minor modifications to the south eastern boundary.	Reason  Update
		U inti	Trave Employment Site Premary Employming Area Wittellie Hashes Name  © Emen Copyright and destinate right 200 Colmence Survey Lineaux marker 1000300	The Enginyment Site Princery Enginyment Area Wildlife Hubital Retears 6 Crosen Copyright and delabase right 2022 Ordnance Survey Literore number 1902/3088

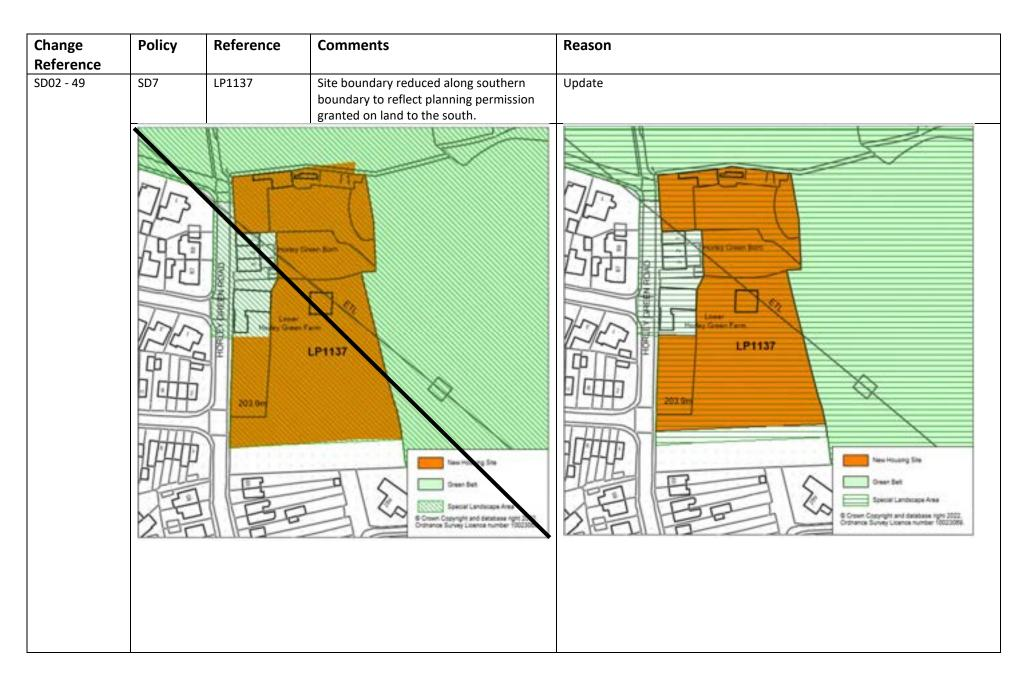
Change Reference	Policy	Reference	Comments	Reason
SD02 - 44	SD5	LP0815	Site boundary has been reduced to reflect the planning permission boundary for site.	Update
	GN6	18-12	Land to the west of LP0815 designated Open Space to ensure play area is retained.	Update
	Open I Out of Primar		P0815	LP0815  LP0815  Interest Nationality Cities  Open States  Firming Companyment Area  Privally Companyme

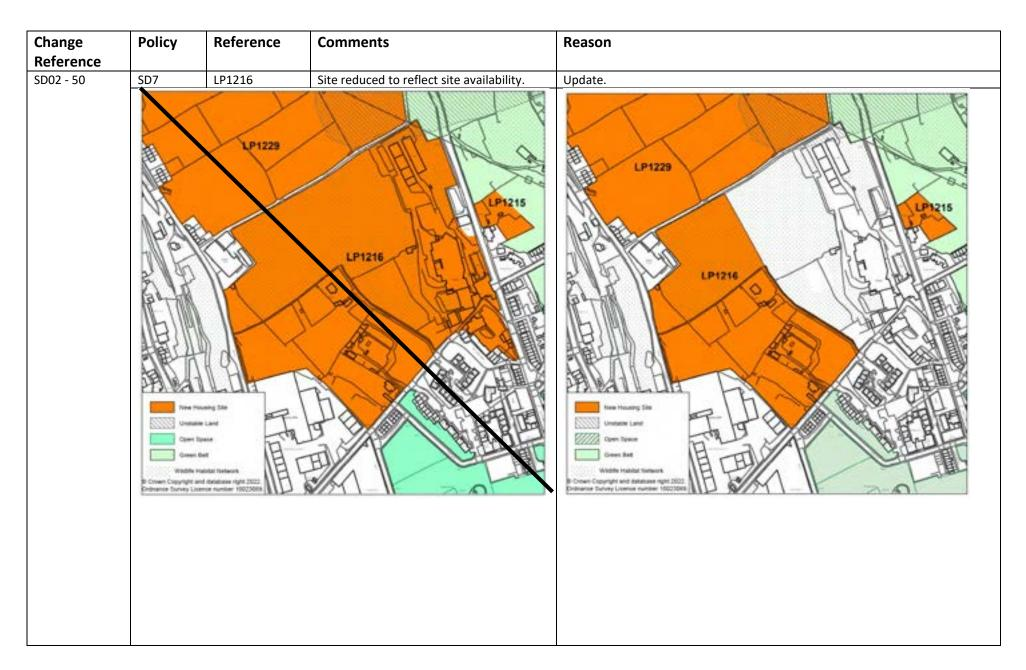
Change Reference	Policy	Reference	Comments	Reason
SD02 - 45	SD7	LP0983	This site was consulted on during the CC39	Inclusion of New Housing Site LP0983
			Consultation.  Grean field  Wilde Habital Network  O'Clinan Copyright and Salabase right to Co	Posso  Po



Change Reference	Policy	Reference	Comments	Reason
SD02 - 47	SD7	LP1128	This site was consulted on during the CC39 consultation.	Inclusion of New Housing Site LP1128
			Name Woulding Offer Green Best Windlife Hosotot Netherit  Ordinance During Literine number (002300)	LP1197  LP1196  Orient Set  Orient Set Survey Literior Francisco Servey Literior Francisco Franc

Change Reference	Policy	Reference	Comments	Reason
SD02 - 48	SD5	LP1134	Amended boundary reflect updates to the most recent OS base map (March 2021), resulting in minor modifications to site area.	Update
			Water Supplyward Side  Primary Simply count Jose  Primary Simply count Jose  Consensation Across  Consensation Acr	LIP1134  Wee Employment Site Prinsip Employment Area Convention Areas Conv

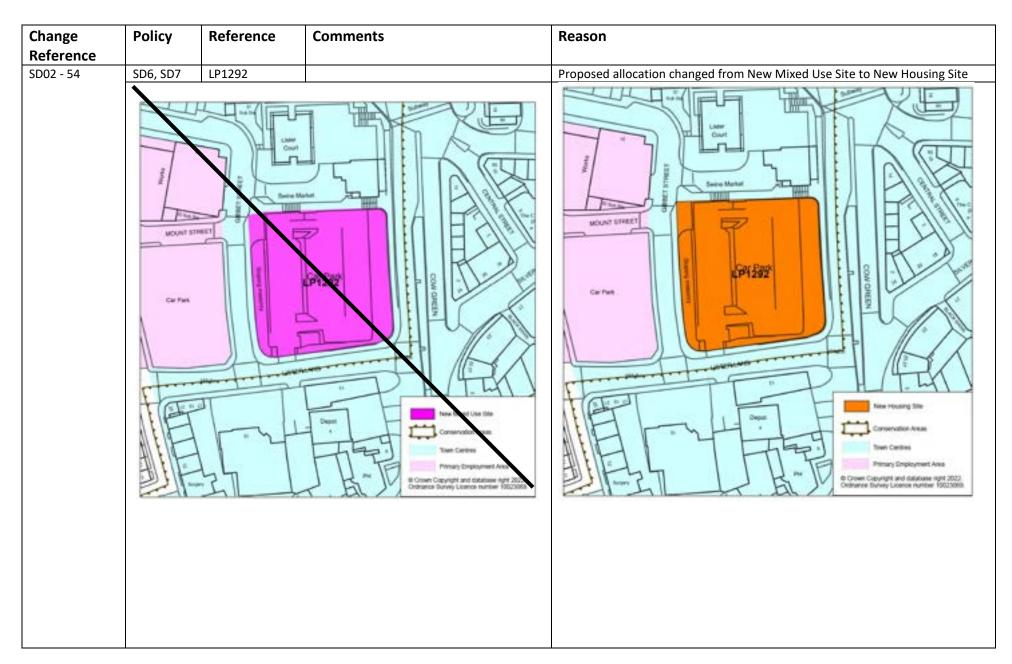




Change Reference	Policy	Reference	Comments	Reason
SD02 - 51	SD5	LP1218	Amended boundary reflect updates to the most recent OS base map (March 2021), resulting in minor modifications to site area.	Update
			LP1215  LP1215  LP1215  New Employ and Side Primary Employment Nove Widdle Hadrat Network  O Crewn Copyright and delelates right 200 Crishanize Survey Licenses number 10003000	LP1218  LP1218  LP1218  LP0505  LP1218  Make Employment S&n Premary Employment Area  Workline Halded Treework  © Crew's Copyright Administer right 2023. Orthorous Environ Lateral monitor (VECTOM)

Change Reference	Policy	Reference	Comments	Reason
SD02 - 52	SD5	LP1231	Amended boundary reflect updates to the most recent OS base map (March 2021), resulting in minor modifications to southern boundary of the site.	Update
	Prima [////] Open	Employment Sile by Employment Alea Square NI and distances right 2000.	A STATE OF THE STEE.	LP1231  Iver Employment Site Princey Employment Anna Open Space 6 Cross Copyright and distributed right 2022. Ordinates Survey Liversen number 195(2006)

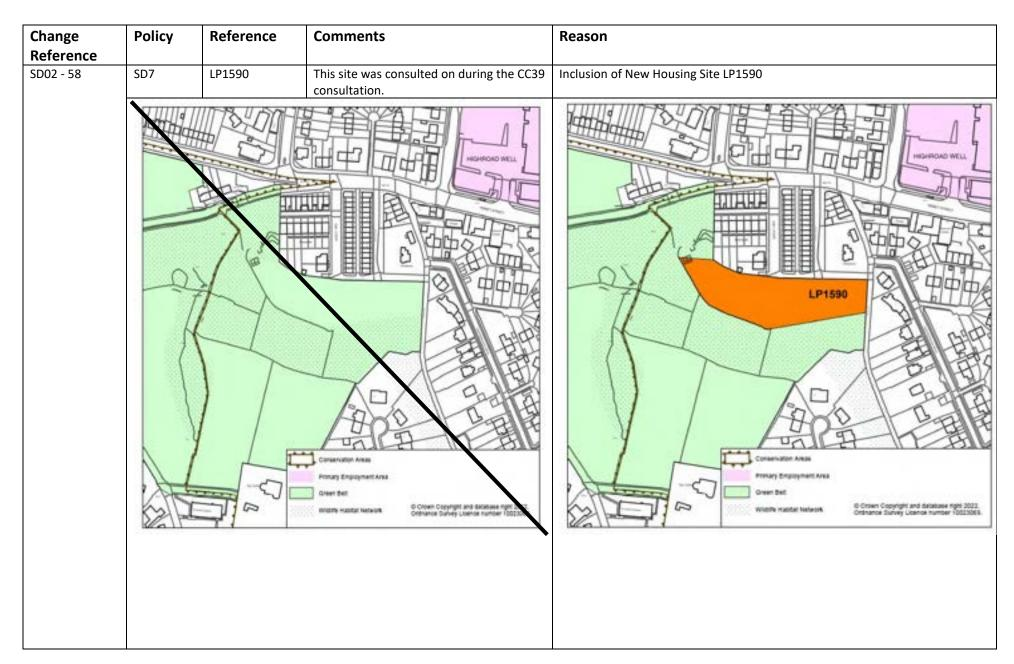
Change Reference	Policy	Reference	Comments	Reason
SD02 - 53	SD6	LP1287		Proposed allocation is deleted from the Plan. The site has been developed as a Sixth Form College.
	Coreer	are databas per 2003 coron number 101000	P1287	Communition Anias Primary Shogong Ania Toan Cardina  8 Communition Statistics (Apr. 2002) Orderina Sturyl, Lienten expriser 5002500.  Surry Communities (Apr. 2002)  Surry Communities (Ap

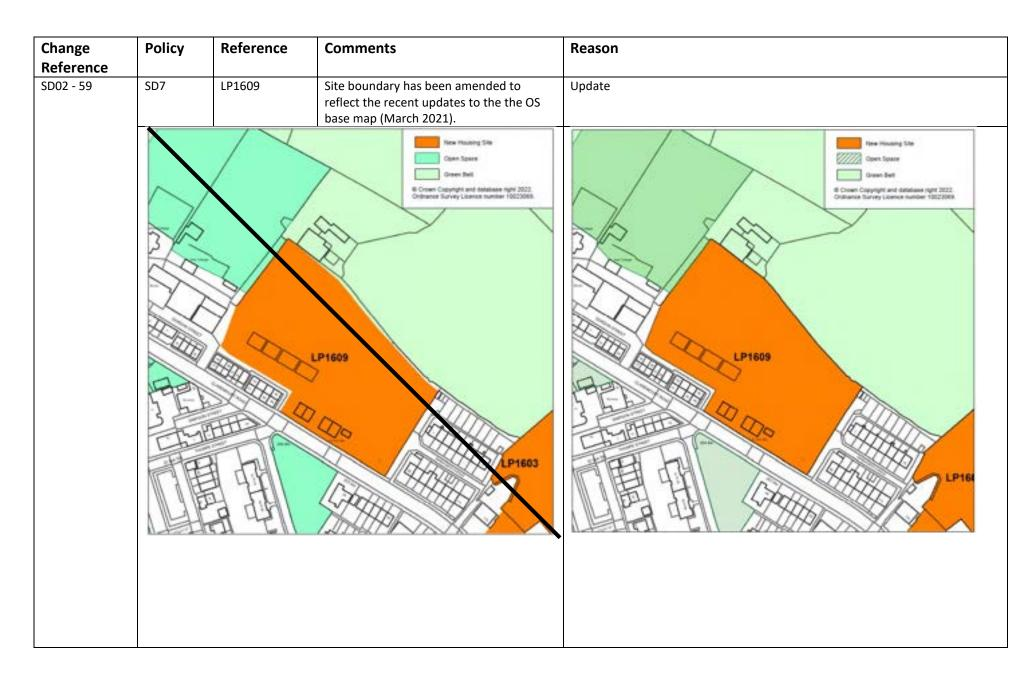


Change Reference	Policy	Reference	Comments	Reason
SD02 - 55	SD7	LP1409	This site was consulted on during the CC39 consultation.	Inclusion of New Housing Site LP1409
			Disused Nur Formation  Green Berl  William Hazilid Notwork  Greenand Disney Litering number (OSEDIS)	LP1409  LP1409  LP1409  Committee of the

Change Reference	Policy	Reference	Comments	Reason
Change Reference SD02 - 56	SD5	LP1433	Amended boundary reflect updates to the most recent OS base map (March 2021), resulting in minor modifications to site area.	Update  Update  Latyship Mills Bus
	g	1 1 1 1 1 1 1 1 1 1 1 1 1 1 1 1 1 1 1	P1433  New Employment of Widdle Hackat Network  6 Crown Capright and delations right 30 Children Strivey Literies number 1000301	Department Site  Wildlife Hardrad Remork  © Crown Copyright and database right 2002  Gerbrance Survey Livence marker 1002 2009

Change Reference	Policy	Reference	Comments	Reason
SD02 - 57	SD7	LP1487	Proposed allocation is deleted from the Plan	Addition of new compensatory Open Space designation for sites LP1486, LP1488 & LP1489 as amenity green space for recreational use.
	GN6	New-1487 Amenity Land (CMBC owned).		Addition of new compensatory Open Space designation for sites LP1486, LP1488 & LP1489 as amenity green space for recreational use.
	Great		LP1488 LP1489	New-1487 LP1488  New-1487 LP1488  IP1489  Claver States  Green find  Order States  Driver States  Order States  Or

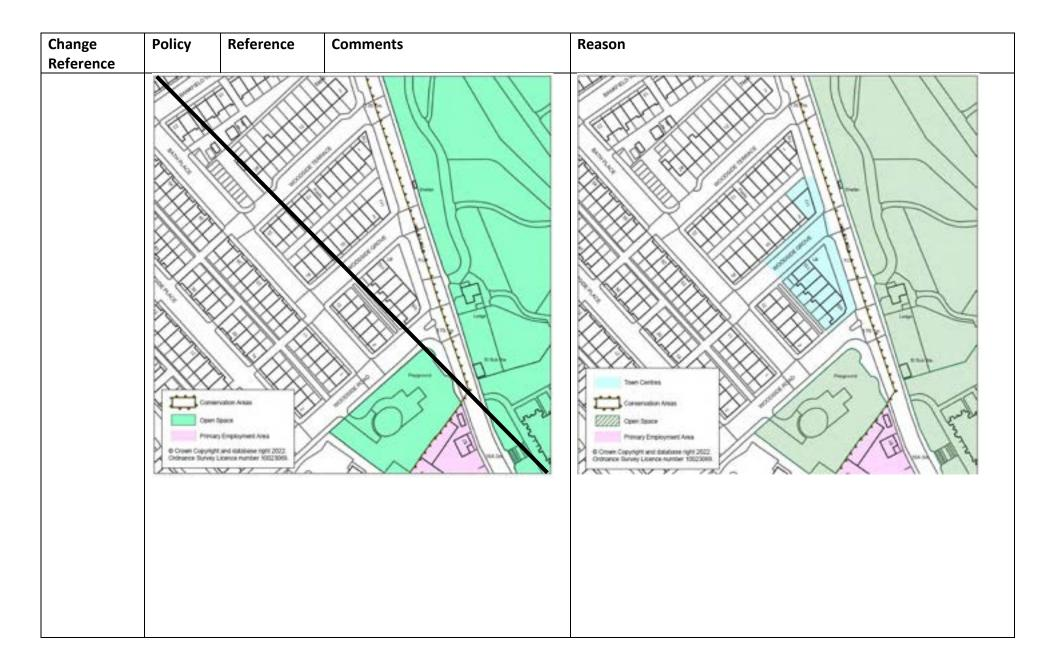


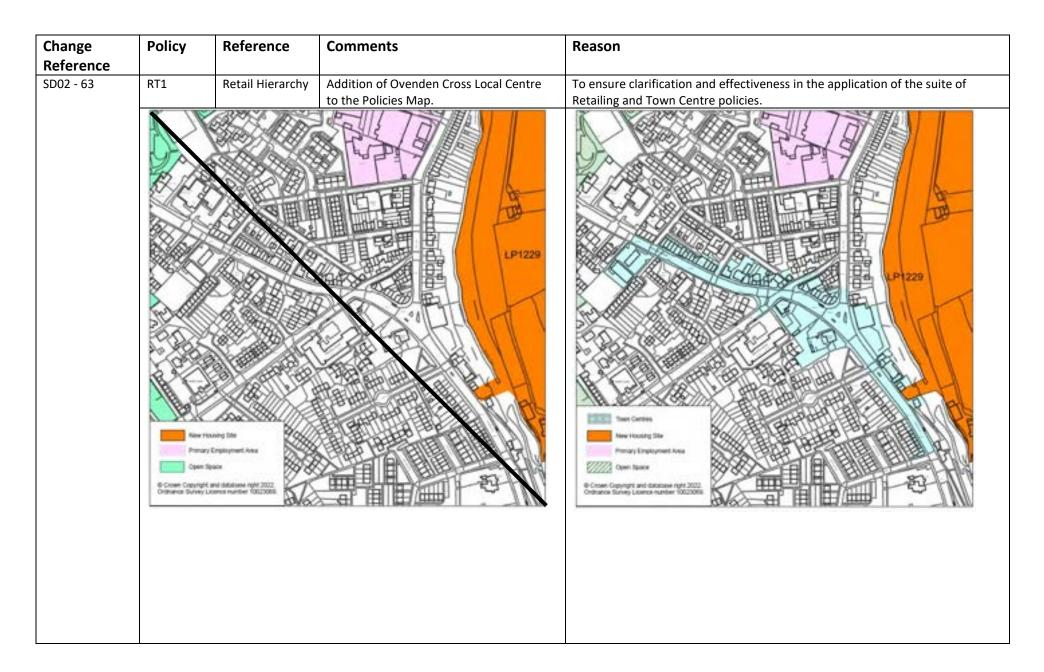


Change Reference	Policy	Reference	Comments	Reason
SD02 - 60	EE1	Primary Employment Area	PEA has been deleted at 52 Beacon Hill Road, Halifax due to completion of residential development. This is a deletion of 0.07ha of PEA.	To ensure clarity and effectiveness of the application of Policy EE1.
	H	V Employment Ansa or and chateness right 2022 (Lisenice Furtilizer 10022008)		Assert Capyright and distributes right 2022. Continues Survey Legence earmer 10020009

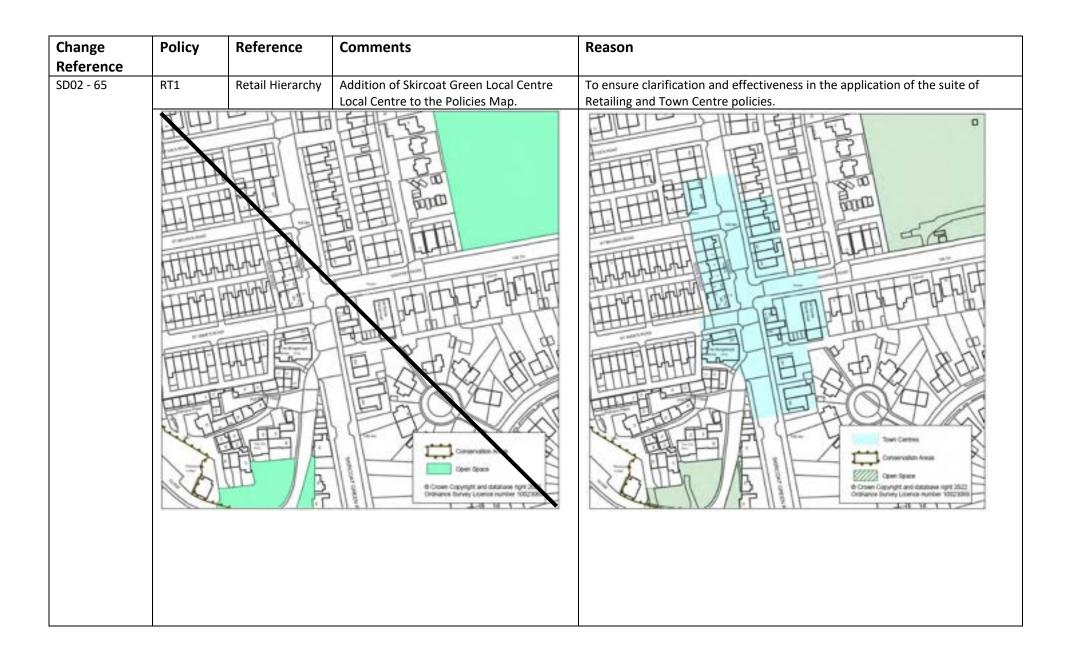
Change	Policy	Reference	Comments	Reason
Reference SD02 - 61	EE1	Primary Employment Area	PEA has been deleted at Netherton House, Brow Lane, Halifax due to completion of residential development. This is a deletion of 0.07ha of PEA.	To ensure clarity and effectiveness of the application of Policy EE1.
		or Complement Areas get used describes eight 2022; yet used a number 1002/2006	Nacharton Works	Nesherton Works  Grand Capragil and distalate rigit 2022 Grenarca Barryi Lances number (502)2005







Change	Policy	Reference	Comments	Reason
Reference SD02 - 64	RT1	Retail Hierarchy	Addition of Queen's Road South Local Centre to the Policies Map.	To ensure clarification and effectiveness in the application of the suite of Retailing and Town Centre policies.  The suite of Retailing and Centre of Suite



Change Reference	Policy	Reference	Comments	Reason
SD02 - 66	RT2	Shopping Frontages	Removal of the Primary and Secondary Frontages designation in Halifax Town Centre.	As a consequence of Main Modification to Policy RT2.
	4	many Portrail Frontings  Continues  Total and continues regim 2002  Total and continues  T		Primary Middle Frontage Biscondary Biscondary Middle Frontage Biscondary Biscondary Middle Frontage Biscondary B

Change Reference	Policy	Reference	Comments	Reason
SD02 - 67	GN6 – Open Space	New-117 Sports and/or Recreation Ground at Calderdale College, Halifax.	Removal of new college buildings from open space designation.	Update
	\$20000 Opt			Cycle Spring Street Fundaments  Copen Spring Spring Street Street  Copen Spring Street Street  Copen Spring License Automorphism  Copen Spring License Autom

Change Reference	Policy	Reference	Comments	Reason
SD02 - 68	GN6 – Open Space	New-117 Amenity Land at Calderdale College, Halifax	Removal of new college buildings and inclusion of full sports pitch in open space designation. Open Space typology is no longer Amenity Land as site is now used as sports pitches. Therefore, typology has been reclassified from Amenity land to Sports and/or Recreation Ground.	Update
	© Charle Copyri			Coper Sparse Manifecture  Coper Sparse Statement engage Statement  Coper Sparse  C

Change Reference	Policy	Reference	Comments	Reason
SD02 - 69	GN6 – Open Space	25-05a Amenity Land 60 Copley Lane, Halifax	Removal of Open Space site 25-05a as site is built out.	Update
	(a)	art Square Medification art Square Submission art Square Submissio		Cipum Space Mindification Cipum Space Mindification Cipum Space Studentinates  © Consert Cipum Space Studentinates  © Consert Space Studentinates  © Conser

Change Reference	Policy	Reference	Comments	Reason
SD02 - 70	GN6 – Open Space	New-56 Allotments/ Small Holdings Land Off Common Lane, Bank Top, Halifax	Removal of Open Space site New-56 as site is built out. Formerly disused allotments.	Update
	O Cross Copy Ordinator Suri	Space Modification  Space Submission  Space Subm	BANK TOP	BANK TOP  To Open Space Visitings  Open Space Visitings  Open Space Visitings  Other Space Statement  Other Space

Change Reference	Policy	Reference	Comments	Reason
SD02 - 71	WA2	W4	Proposed Waste Allocation	Update
				Proposed Visals Sites  Also Pissaling Site  Printing Employment Sites  Mare Propriet Internation  Channel Salaring Formation  Channel Salaring Formation  Channel Salaring Formation  Common Compiler and debites on right 2023  Common Salaring Islamine awarder (907356)

Change Reference	Policy	Reference	Comments	Reason
SD02 - 72	WA2	WLP2	Site no longer proposed as a Waste allocation	Update
	WA5	WEX20	To show the location of existing Waste sites on the Policies Map.	Update.
	Green	proced Yourise Sites are Back forgo Universit Sites and Landinage Area Site Hastella Reduced Figel and Soldshares right 2002 (Inc.)		Enabling Vivola Silve General Ret Unshalfel Land Especial Landscape Anna Vitiditie Haldhalf Network G-Crison Colpylight and database digit 2022 Gritoma Sorwey Literace madder 1902/2009

Change Reference	Policy	Reference	Comments	Reason
SD02 - 73	WA6	WEX4	To show the location of existing waste sites on the Policies Map	Update
				Challey Wates 5th  Financy Englishment Area  Rev Mined Use Dis  Open Space  O Chamo Copyright and database right 2522  Ordinance Disrey Lizence marker 70023085

Change	Policy	Reference	Comments	Reason
SD02 - 74	WA6	WEX9	To show the location of existing waste sites on the Policies Map	Update
	WA6	WEX12	To show the location of existing waste sites on the Policies Map	Update
				Emiling Waste Site  New Holizony Brighton  Companyation Amage  Primary Employment Amage  Primary Employment Amage  Primary Employment Amage  Primary Employment Amage  Open Spring  Holoric Faults and Centers  1/10886 Anderse Fault 2022  Octowne Survey Lieutes number 1902 2022  Octowne Survey Lieutes number 1902 2020

Change Reference	Policy	Reference	Comments	Reason
SD02 - 75	WA6	WEX16	To show the location of existing waste sites on the Policies Map	Update
				Enabling Windows Use  Open Space Primary Englishment Area Timer Common 8 Creams Sturrey Libraria morbine 19822200

Change Reference	Policy	Reference	Comments	Reason
SD02 - 76	WA6	WEX17	To show the location of existing waste sites on the Policies Map	Update
				Existing Visuals Siles  Openial Landincape Area  Orane Bald  O Circum Capyrights and detailease right 2003  Orientation Source (Licenon number 1902)000

Change Reference	Policy	Reference	Comments	Reason
SD02 - 77	WA6	WEX18	To show the location of existing waste sites on the Policies Map	Update
				Estimacy Waters life  New Immaning Site  Town Cardines  Primary Employment Area  Claim Signers  Whitelity Hand Editablese right 3(2) Collaboration Storrey Licenses manufact 10(2)(2)(1)

Change	Policy	Reference	Comments	Reason
Reference				
SD02 - 78	WA6	WEX22	To show the location of existing waste sites on the Policies Map	Update
	WA6	WEX24	To show the location of existing waste sites on the Policies Map	Update
				Entering Wiseas Site  Cipen Space  Cipen Space  Chanatical Land  Special Landinatory Foun  Committee  Wiseas Analysis Manuscrip  Cipens Cippulpt and distributes rigor 2522  Chanatical Entering Utilization Analysis  Cipensing Landinatory Analysis  Cipensi

Change Reference	Policy	Reference	Comments	Reason
SD02 - 79	WA6	WEX25	To show the location of existing waste sites on the Policies Map	Update
				Edialog Waste Site  Edialog Waste Site  Edialog Waste Site  Oranno Road  Oranno State  Oranno State

Change	Policy	Reference	Comments	Reason
Reference SD02 - 80	MS5	MLP2	To show the location of mineral allocations on the Policies Map	Update
			allocations on the Policies Map	Excellent Mineral Siles  Finaling Sile  Open Ball  Open Ball  Visible Habital Fratorick  S Chronic Capyright and distalates right 2022  Open Ball  Visible Habital Fratorick  S Chronic Sharry Literica number 1007:500

Change Reference	Policy	Reference	Comments	Reason
SD02 - 81	MS5	MLP9	To show the location of mineral allocations on the Policies Map	Update
				Open Space  Chamber Land  Orean Ball  Orean Survey Unercue number 90(2)30(5)

Change Reference	Policy	Reference	Comments	Reason
SD02 - 82	MS5	MLP11	To show the location of mineral allocations on the Policies Map	Update
				Curry (de)  Signa Shalls  Sign

Change Reference	Policy	Reference	Comments	Reason
SD02 - 83	MS5	MLP12	To show the location of mineral	Update
			allocations on the Policies Map	
				Enhiting Minuted Sites Unstable Lands Speed Unstable Landscape Area Speed Landscape Area Widdle Hebbat Returns  © Cincel Copyright and desidease right 3007 Ordinance Surving Licenson number WIGI, 2009

Change Reference	Policy	Reference	Comments	Reason
SD02 - 84	MS5	MLP13	To show the location of mineral allocations on the Policies Map	Update
				Existing Milmost Dises Cigura Taesas Special Landscape Assa Vitalitis Hadded Haboust Ochanic Springly and database rings 2022 Ochanics Springly Linears success (SCS)

Change Reference	Policy	Reference	Comments	Reason
SD02 - 85	MS5	MLP14	To show the location of mineral allocations on the Policies Map	Update
				Colory Mineral Sites  Cosen San  Widdle Habitus Network  O'chance contact 19023966

Change	Policy	Reference	Comments	Reason
Reference SD02 - 86	MS5	MLP15b	To show the location of mineral allocations on the Policies Map	Update
				MLP15e  MLP15e  MLP15e  Common Signate  Signatian Landbulges Anne  Gareer Belt  Villabits Haldard Mobinesh  © Crown Copyright and dandbase marker (500,200)

Change Reference	Policy	Reference	Comments	Reason
SD02 - 87	MS5	MLP16	To show the location of mineral allocations on the Policies Map	Update
				Curricovinsial  Chem Space  Special Landscape Area  Chem Bull  Che

Change Reference	Policy	Reference	Comments	Reason
SD02 - 88	MS5	MLP17	To show the location of mineral allocations on the Policies Map	Update    Commission   Commissi

Change Reference	Policy	Reference	Comments	Reason
SD02 - 89	MS5	MLP20	To show the location of mineral allocations on the Policies Map	Update
				Unable Land Special Landscape Area  Videlic relation Vidence States  Commo Copyright States States  Videlic relation Vidence States  Commo Copyright States States  Vidence States State

Change	Policy	Reference	Comments	Reason
Reference SD02 - 90	MS5	MLP22	To show the location of mineral allocations on the Policies Map	Update
				Existing Minured Stines Unstable Land Special Landscape Area  Violatios Instables National Violatios National Violational Violati

Change	Policy	Reference	Comments	Reason
SD02 - 91	MS5	MLP26	To show the location of mineral allocations on the Policies Map	Update
			anocations on the Policies Map	Existing liferant Titles  Signated Landscape Area  One filled  Vitidite Halded Network  © Crosson Capyright and Gandanas light 2023  Ordered Study Vitidite Common Study Liberace musting 1922206

Change Reference	Policy	Reference	Comments	Reason
SD02 - 92	MS5	MLP27	To show the location of mineral allocations on the Policies Map	Update
				Existing filterersi filtere Special Landscape Area General Ball Wilsillia Halikati Naturaki Gottom Cappright and disablesse right 2022 Ordneros Sorrey Lisance number 10023005

Change Reference	Policy	Reference	Comments	Reason
SD02 - 93	MS5	MLP29	To show the location of mineral allocations on the Policies Map	Update
				Programed Ulmeral Sites New Housing Sites Copen. Space Co

Change Reference	Policy	Reference	Comments	Reason
SD02 - 94	MS5	MLP30	To show the location of mineral allocations on the Policies Map	Update
				Proposed Mineral Sites Open Space Existing Winesel Sites Open Space Existing Winesel Sites Open Space Existing Winesel Sites Open Space Uniform Si

## 4. Hebden Bridge Local Plan Area



Change	Policy	Reference	Comments	Reason
Reference SD02 - 95	GN3 Natural Environ ment (Local Wildlife Site)	New High Laithe Farm	New LWS designated on 9th May 2019.	Update
				Start Octob  Start

Change	Policy	Reference	Comments	Reason
Reference SD02 - 96	GN3 Natural Environ ment (Local Wildlife Site)	Hollin Hall	New LWS designated on 9th May 2019.	Update
				Lincar VOLANIA Site Mindification  Lincar VOLANIA Site Mindification  O Common Capacity of and Anthonous of 2000 Debauma Sixtres Lincon number FOUZBOR  Debauma Sixtres Lincon number FOUZBOR

Change Reference	Policy	Reference	Comments	Reason
SD02 - 97	GN3 Natural Environ ment (Local Wildlife Site)	Clough Hole Pasture	New LWS designated on 12th December 2019.	Update
				Local Villadits Site Modification  Local Villadits Site Submission  G. Conson Spayinght and diseases right 2022 Ordinaria Sistrey Licence number 19022009.

Change	Policy	Reference	Comments	Reason
Reference SD02 - 98	GN3 Natural Environ ment (Local Wildlife Site)	Crimsworth Dean Pastures	New LWS designated on 12th December 2019.	Update
				Local Wildlife Site Modification  Local Wildlife Site Submission  O Cross of Admission (side 2022)  Primates Survey Lizance number (1002)2568

Change Reference	Policy	Reference	Comments	Reason
SD02 - 99	GN3 Natural Environ ment (Local Wildlife Site)	Hardcastle Crags	Amended Boundary to LWS agreed on 12th December 2019.	Update
	E000	Local Widdle Site Modification Local middle Site Submission Cogungle and destabase right 2022 Farming Lineaux number \$1022300		Local Weble Site Modification  Local Weble Site Modification  Local Weble Site Submission  Content Compiled and distalance right 9352  Ordeance Survey License number 19932300

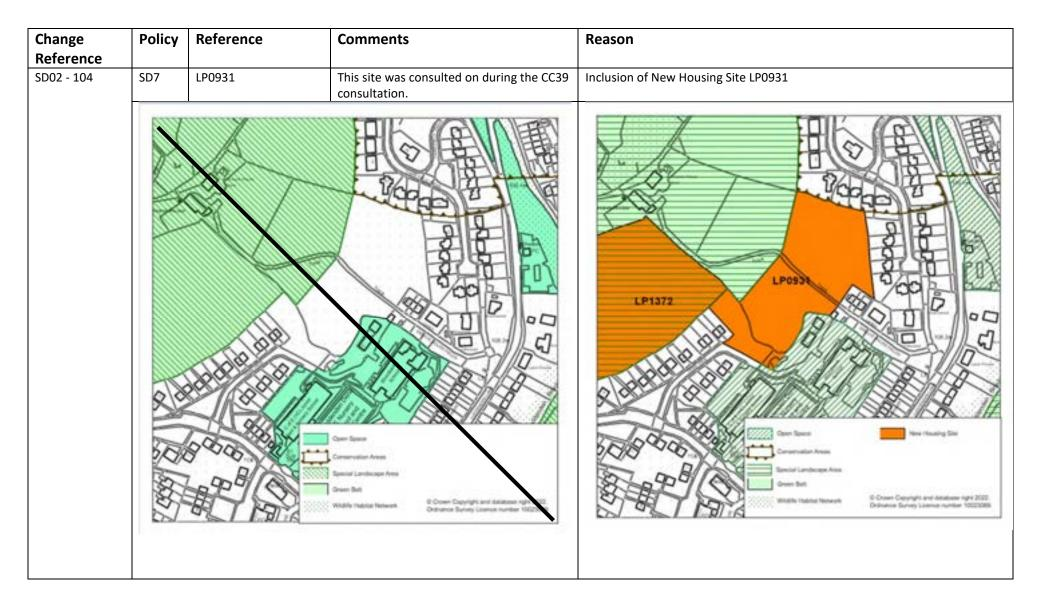
Change Reference	Policy	Reference	Comments	Reason
SD02 - 100	WA6	WEX3	To show the location of existing waste sites on the Policies Map	Update
				Eshdring Waters Size  Primary Engalsyment Ansa Other Retail Area Open Space Sp

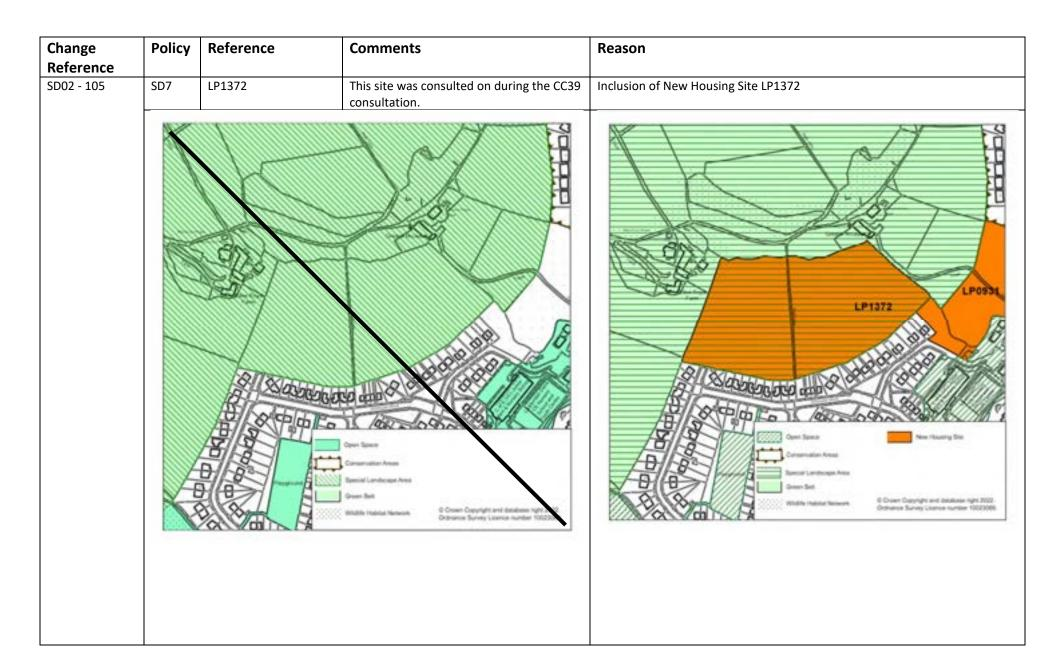
Change Reference	Policy	Reference	Comments	Reason
SD02 - 101	WA6	WEX8	To show the location of existing waste sites on the Policies Map	Update
				Existing Visuals Size  Printery Englisyment Assa  Charac Bulb  Visitinal Research  Charac Stary right and database right 2002  Otherway Stary Literary materials (SECCIONS)

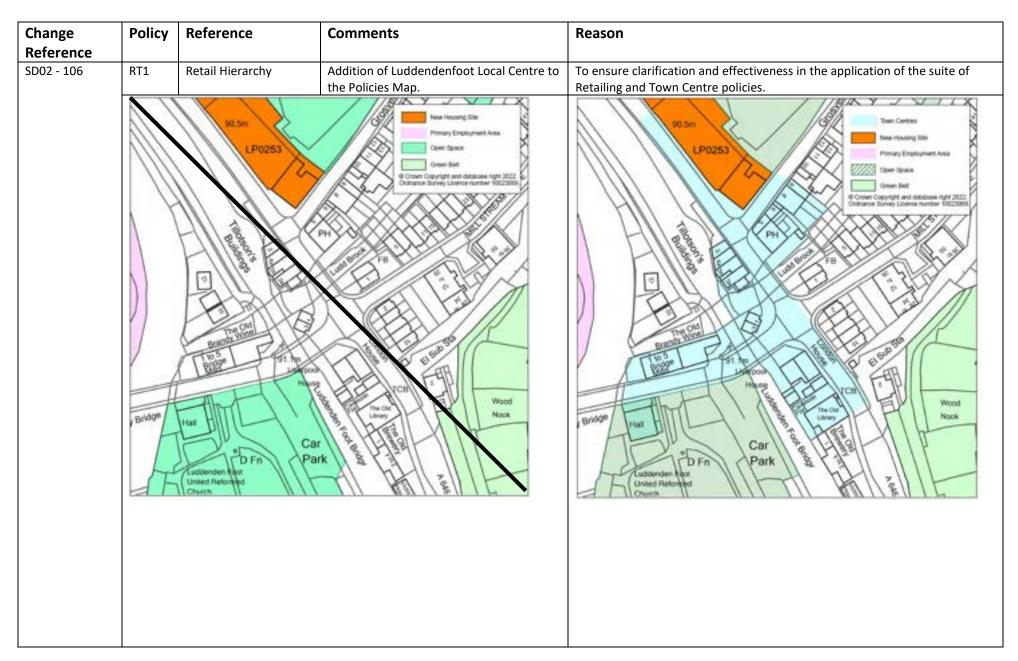
Change Reference	Policy	Reference	Comments	Reason
SD02 - 102	WA6	WEX14	To show the location of existing waste sites on the Policies Map	Update
				Existing Yearls She Squested Landscape Anab Green Ball Widelin Righter Sentence  O'Cream Clayyright and distributed folio 20200  O'Hannas Barney Lonesse municipe 192200

Change Reference	Policy	Reference	Comments	Reason
SD02 - 103	MS5	MLP21	To show the location of mineral allocations on the Policies Map	Update
			and during off the Foliates (Walp	Space Landscape Area  VMdN+ Habitat Rehard  O Chown Copyright and Setabases right 2023 Odmente Survey Literatus manked 9023006

## 5. Mytholmroyd Local Plan Area







Change Reference	Policy	Reference	Comments	Reason
SD02 - 107	GN3 Natural Environ ment (Local Wildlife Site)	Great House (Cragg Vale)	New LWS designated on 12th December 2019.	Update
				Lacal Widdle Size Madikasine  Local Widdle Size Madikasine  Crown Capyright and disalasas right (2012) Orithants Survey Lander marker 1002509

Change Reference	Policy	Reference	Comments	Reason
SD02 - 108	GN3 Natural Environ ment (Local Wildlife Site)	Ridings	New LWS designated on 12th December 2019.	Update
				Lucial Wildlife Size Modification  Local Wildlife Size Submission  O Count Copylight and Methods right 2022 Christones Survey Lisamon monther (1022)(01)

Change Po Reference	olicy	Reference	Comments	Reason
SD02 - 109 GN Nat Env me (Lo	itural viron ent ocal ildlife	Hoyle Grassland	New LWS designated on 12th March 2020.	Update
				Local Illustries Size Madification  Local Illustries Australia  O Crown Copyright and databases (o)to 2022 Ordinance Sizerny Licences number (6)(2)(6)

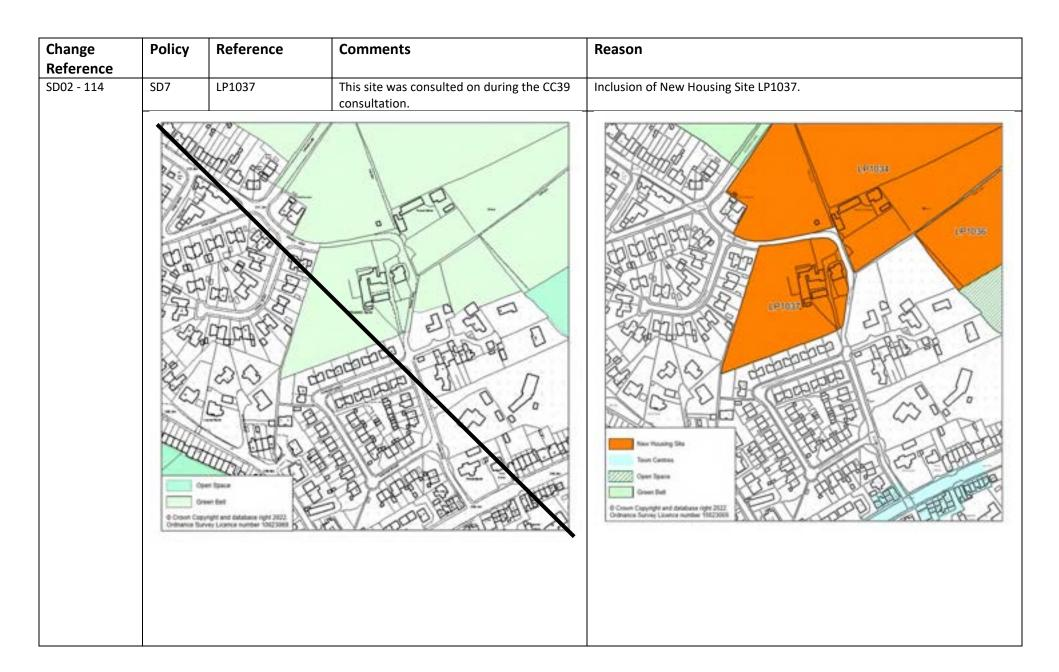
Change Reference	Policy	Reference	Comments	Reason
SD02 - 110	WA6	WEX2	To show the location of existing waste sites on the Policies Map	Update
				Exhibiting Visions Size Whitenic Parks and Gardens Lucal Visions Size United Radway Formation Primary Employment Aces United Land Copen Space Green Bell Wildlish Habitian Redwark Common States, Size Size Size Size Size Size Size Size

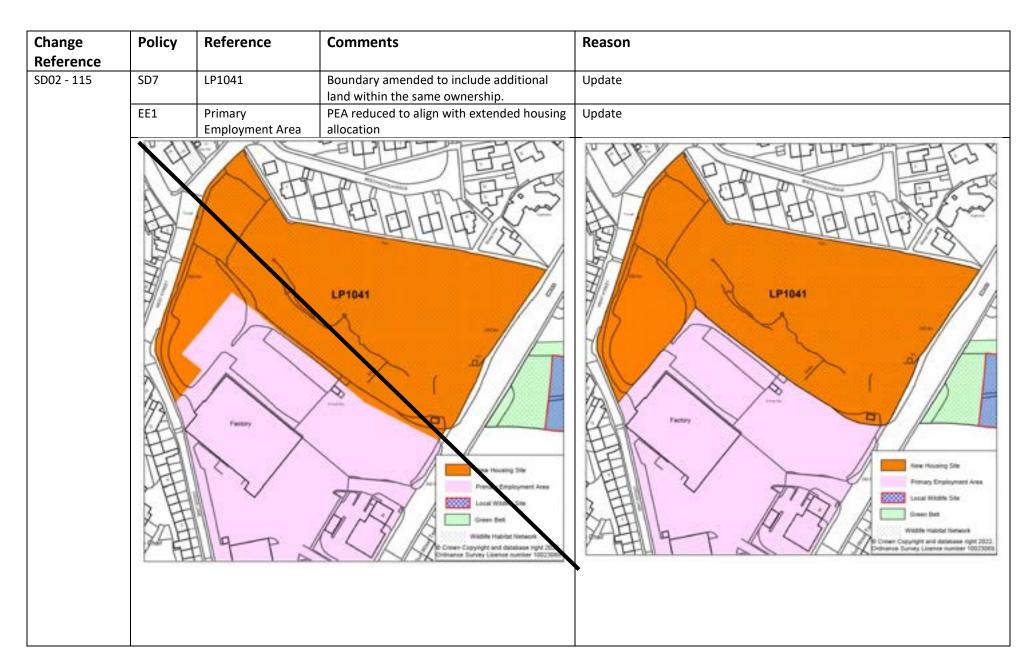
## 6. Northowram and Shelf Local Plan Area

Change Reference	Policy	Reference	Comments	Reason
SD02 - 111	SD7	LP0766	This site was consulted on during the CC39 consultation.	Inclusion of New Housing Site LP0766
	A SOLD TO SOLD THE SO		Cycle Space  Special Landscape Ayes  Character Sales  Cha	Ciper Space  Ciper Space  Virially Indicate Research  Windly Indicate Research  Option and Biology Licenses runtime 10020089

Change Reference	Policy	Reference	Comments	Reason
SD02 - 112	SD7	LP1034	This site was consulted on during the CC39	Inclusion of New Housing Sites LP1034
			consultation.	
		the States and distances right 2022 gives Loance marker 10022000		LP1035  LP1037  LP1038  LP1038

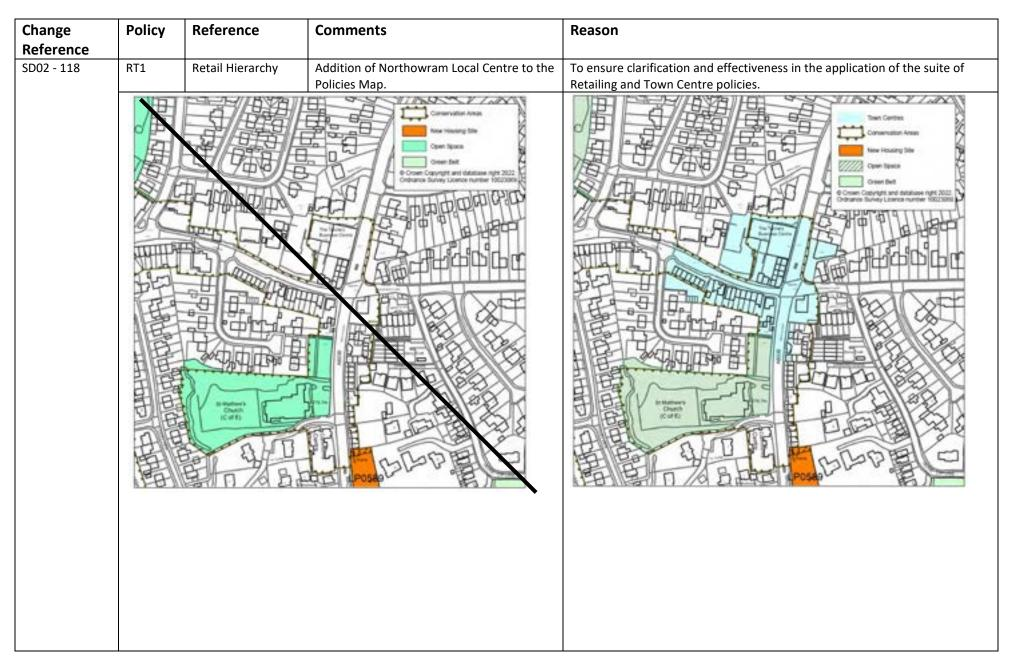
Change Reference	Policy	Reference	Comments	Reason
SD02 - 113	SD7	LP1036	This site was consulted on during the CC39 consultation.	Inclusion of New Housing Site LP1036.
	0	The state of the s		New Housing Site  Open Space  Oranic Corpus States (spin 2022)  Orderson Survey Correct number (50)(2009)

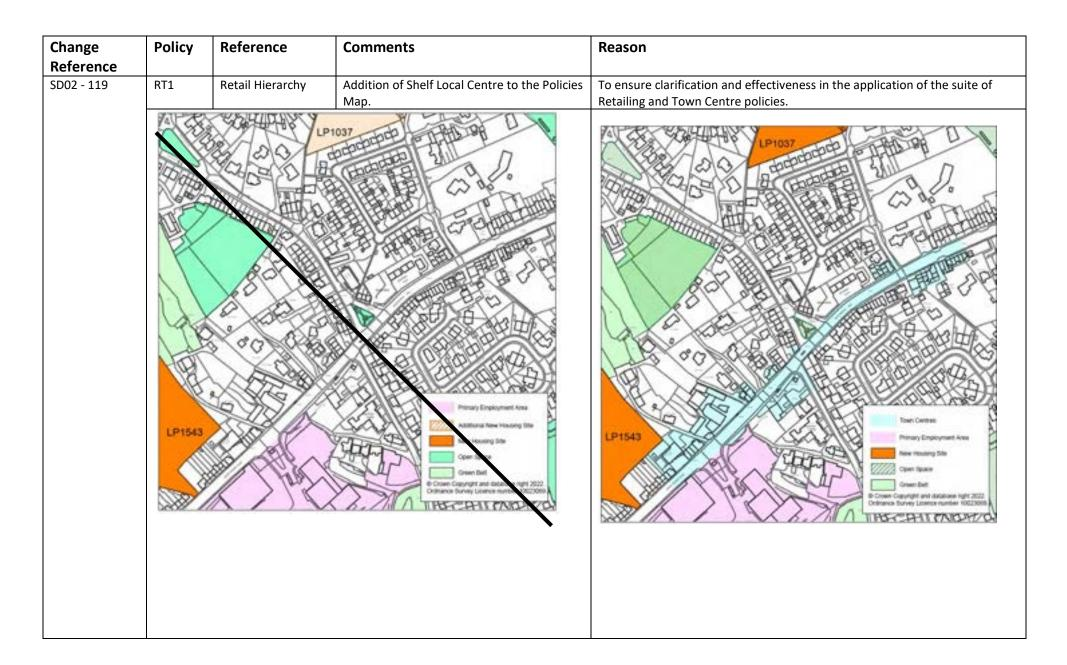




Change Reference	Policy	Reference	Comments	Reason
SD02 - 116	SD7	LP1044	This site was consulted on during the CC39 consultation.	Inclusion of New Housing Site LP1044
	A DO		Cream Ball  Whitely Habitat National  Committee Survey Literate number Visions  Colored Survey Literate number Visions	LP1044  Department of the Common Company of and Assessment of the Common Company of and Assessment of the Common Survey Laurence number 100000000

Change Reference	Policy	Reference	Comments	Reason
SD02 - 117	SD7	LP1523	This site was consulted on during the CC39 consultation.	Inclusion of New Housing Site LP1523
			Open Bases Grann Bel  Wildely Flabrace Number  Open Supersign and details are specific and detai	LP1523  LP1523  When the first face of the face of the first face of the face of the first face of the first face of the first face of the





Change Reference	Policy	Reference	Comments	Reason
SD02 - 120	GN3 Natural Environ ment (Local Wildlife Site)	Shibden Head	Missing from previous GIS layers supplied by West Yorkshire Ecology. This straddles the border with Bradford and was accidentally excluded because the site centroid lies outside Calderdale.	Correction
				Lever Vitable Size Modification  Local Vitable Size Submission  0-Conser Capylight and database right 2023 General Starting Learning transfer 1983 2003

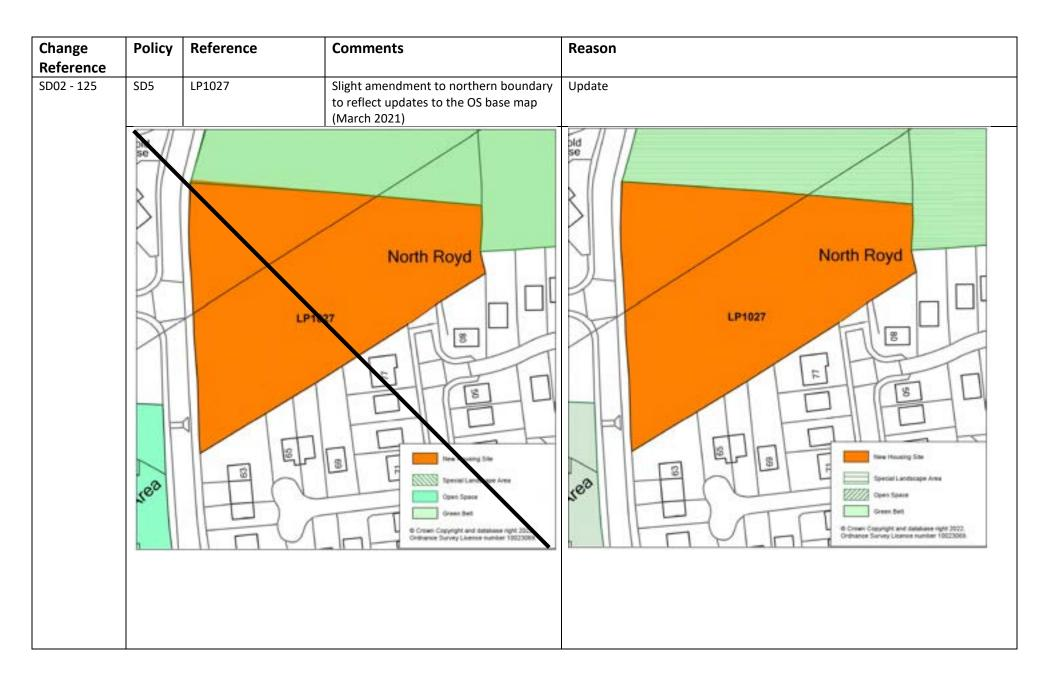
Change	Policy	Reference	Comments	Reason
Reference SD02 - 121	MS5	MLP6	To show the location of mineral allocations on the Policies Map	Update
				Existing librarial libra  Open Space  Greate field  Wildlife Habitach Nationals  Ochamica Survey Librarian regular 2023  Ochamica Survey Librarian regular 2023

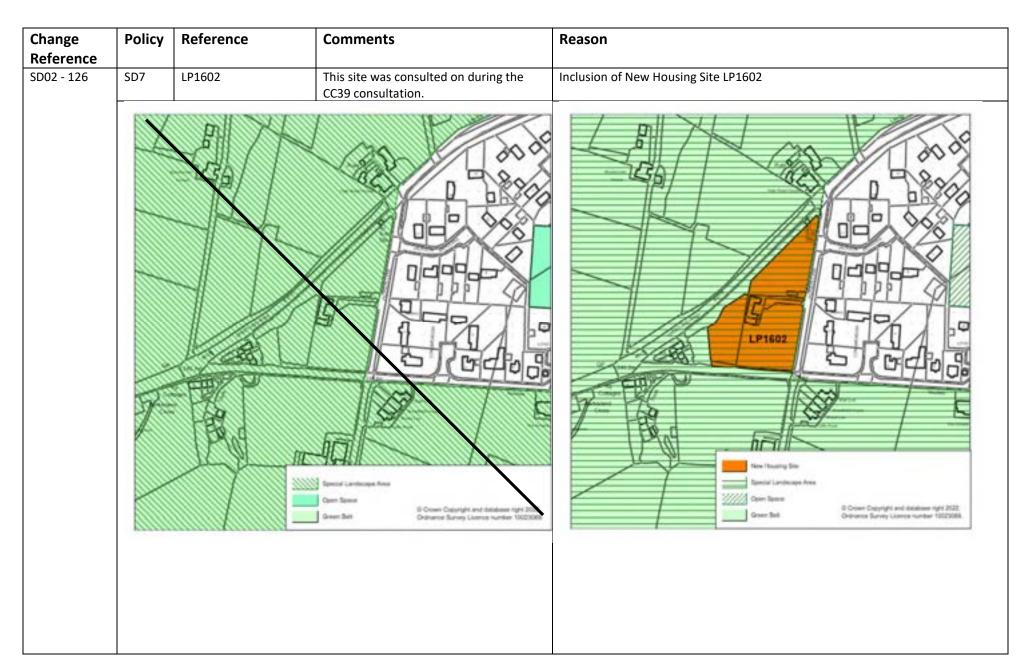
Change	Policy	Reference	Comments	Reason
Reference SD02 - 122	MS5	MLP15a	To show the location of mineral allocations on the Policies Map	Update
				MLP15s  MLP15s

Change	Policy	Reference	Comments	Reason
Reference SD02 - 123	MS5	MLP23	To show the location of mineral allocations on the Policies Map	Update
				Princery Employment Area  Copen Typico  Special Lamidicage Area  Special Lamidicage Area  Ithis Sile Material Flatency Limits and Selections (Spit 2522)  Contractors Survey Licentons conduct 19/22/2019

## 7. Ripponden Local Plan Area

Change Reference	Policy	Reference	Comments	Reason
SD02 - 124	SD7	LP0938	The boundary of the site has been reduced given the availability of the northern portion of the site is unknown but undevelopable in any case.	Update
	EE1	Primary Employment Area	PEA has been extended southwards adjacent to LP0938	To ensure clarity and effectiveness of the application of Policy EE1.
		Primary Employment Area Name Hausing Sile Signatural Area Caper Space Green Size Green S		Pogual  Financy Employment Area  Van Proporty Site  Copen Sterie  Copen





Change Reference	Policy	Reference	Comments	Reason
SD02 - 127	SD5	LP1640	The boundary of LP1640 has been reduced to reflect the existing employment uses on part of the site, and planning approval for a new building for employment use.	To ensure clarity and effectiveness in the application of Policy SD5.
	EE1	Primary Employment Area	PEA has been added at Lucy Zodion, Station Road, Sowerby Bridge. This is a consequence of the reduction of LP1640 in this location, to reflect the recent planning permission. The addition of PEA amounts to an area of 0.67ha.	To ensure clarity and effectiveness of the application of Policy EE1.
		LIFERED OF THE STATE OF THE STA	Cyb  To Employment Dile  France Conjugate and Anton  Woulde reach of federal  Special Landon right (200)  Green Dat  P Cover Conjugate and determine right (200)  Green Dat	LP1540  LP1540  New Employment line Primary Employment Area millifle Huddet hamourk Special Lammage Area Common Deta

Change Reference	Policy	Reference	Comments	Reason
SD02 - 128	GN3 Natural Environ ment (Local Wildlife Site)	Mirey Wall Farm	New LWS designated on 13 <sup>th</sup> December 2018.	Update
				Local Wildlife Site Modification  Local Wildlife Site Modification  Local Wildlife Site Studentime  C Count Capyloigh and Gardaner (spb 2022 Orthogous Survey Licensis number 10025005)

Change Reference	Policy	Reference	Comments	Reason
SD02 - 129	GN3 Natural Environ ment (Local Wildlife Site)	Swamp Dam	New LWS designated on 12th December 2019.	Update
				Local Middle Size Modification Local Middle Size Modification Local Middle Size Submission  C Cases Cognified and distillates right (022) Collection Survivory Lucions survivor (022)

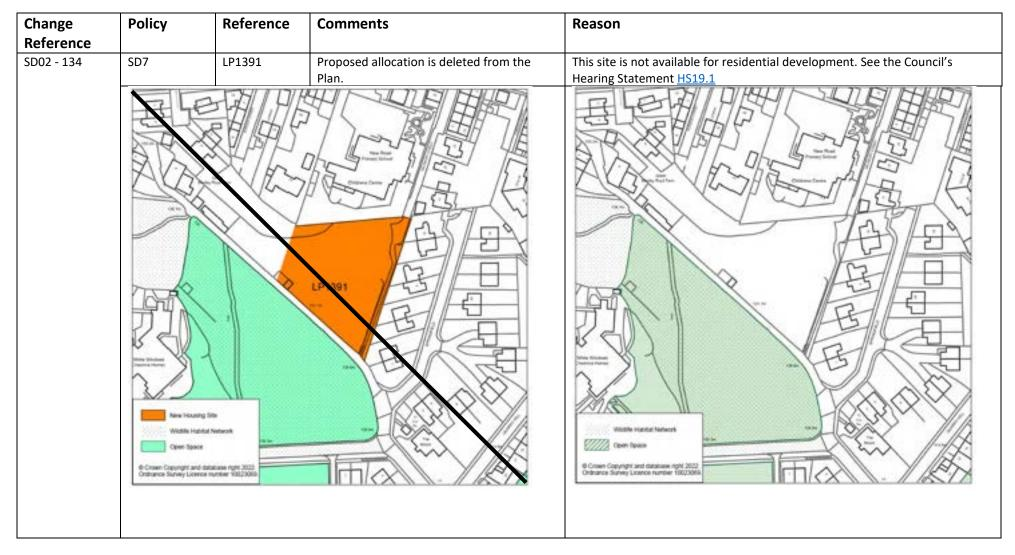
Change	Policy	Reference	Comments	Reason
SD02 - 130	WA6	WEX1	To show the location of existing waste sites on the Policies Map	Update
				Existing Visual Size  Color Testal Area  Disease Balancy Formation  Price of Section State And Section

Change Reference	Policy	Reference	Comments	Reason
SD02 - 131	WA6	WEX11	To show the location of existing waste sites on the Policies Map	Update
				Primary Employment Area  Covern Bull  Unstable Land  Special Land  Special Land  Special Covern Real  Covern Square  Special Land  Covern Square  Covern Square  Special Land  Covern Square  Special Land  Covern Square  C

Change Reference	Policy	Reference	Comments	Reason
SD02 - 132	WA6	WEX26	To show the location of existing waste sites on the Policies Map	Update
				Existing Yireris Site  Existing Yireris Site  Existing Warris Site  Undader Land Green Siel  Viside Halited Network  0 Cream Capyright and distributes right 2023 Orbanica Survey Licence number 19023668

Change	Policy	Reference	Comments	Reason
Reference SD02 - 133	MS5	MLP5	To show the location of mineral allocations on the Policies Map	Update
				Open Space Unintals Land Green Ball  Widdly Habbat National  E-Crown Copyright and delahase fight 2022 Defance Survey Licence survey (Licence Approximated States)

## **8.** Sowerby Bridge Local Plan Area



Change	Policy	Reference	Comments	Reason
Reference				
SD02 - 135	SD7	LP1654	The site boundary has been amended to	Update
			reflect the recent planning permission.	
			P1654  Previously Employment Area  Previously Retail Provisige  Don Space  Open Space  Westitle Industrial National  October Compright and distribution in 19022  Orthwarea Survey License maniser 19022009.	LP1654  LP1654  Pimary Employment Area Pimary Streptor Image Stre Local Wassie Stre Copen Space Copen Space  One Copyright and distallates right 2022 Colleanus Survey Leanute number 18022009

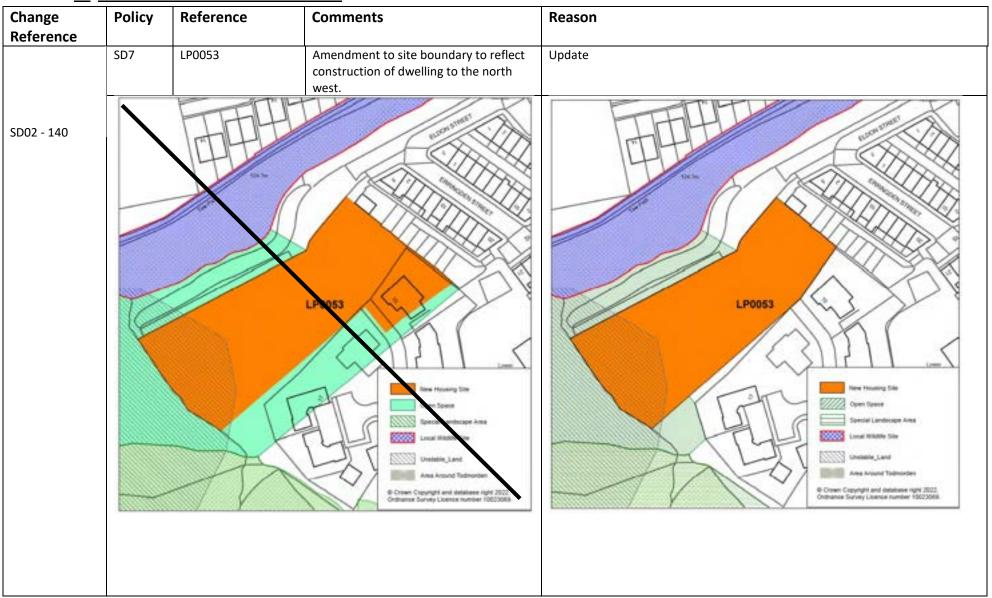
Change Reference	Policy	Reference	Comments	Reason
SD02 - 136	RT2	Shopping Frontages	Removal of the Primary and Secondary Frontages designation in Sowerby Bridge Town Centre.	As a consequence of Main Modification to Policy RT2.
	di Crown Capyings Ordhance Survey	y Russi Francaya dary Hassi Prancaya dary Hassi Prancaya Carden		Plumary Footal Propriate  Plumary Footal Propriate  Best refundy Trade I Tentings  Taken Categorypt and distance right 2022  Orbanics Burvay Librora municle (002306)

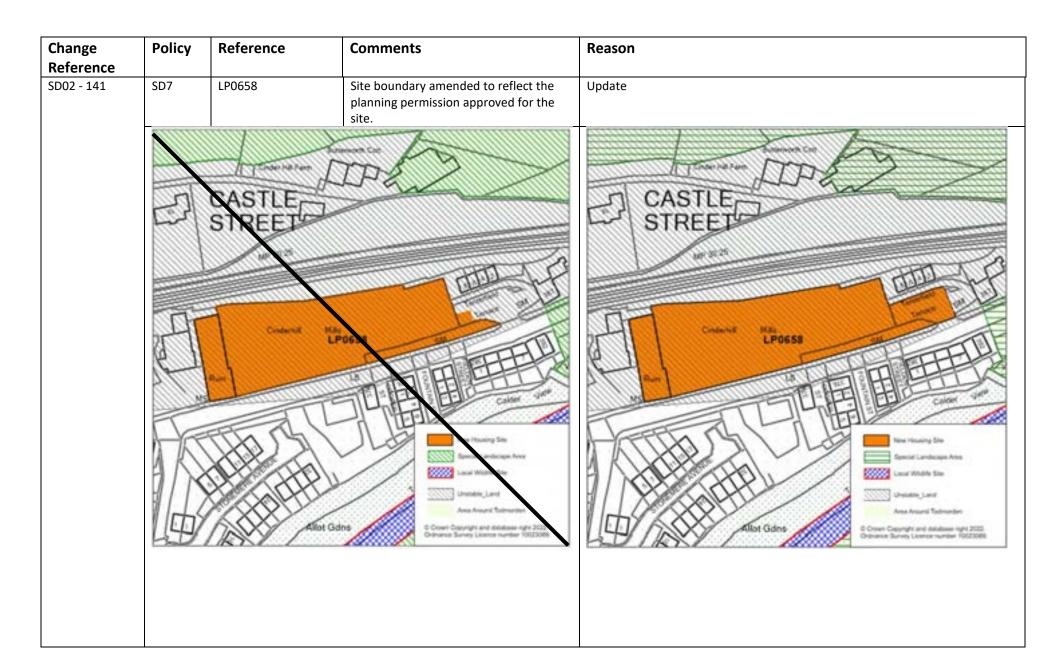
Change Reference	Policy	Reference	Comments	Reason
SD02 - 137	GN6 – Open Space	S6-01 Godfrey Place, Sowerby Bridge.	Removal of Open Space site S6-01 as site is built out.	Update
	Open Span	a Multifusion of distribution (Interest T002200)		Clause Spaces Modification  Clause Spaces Modification  Clause Spaces Substantians (tops 202) Clause Substantians (tops 202)

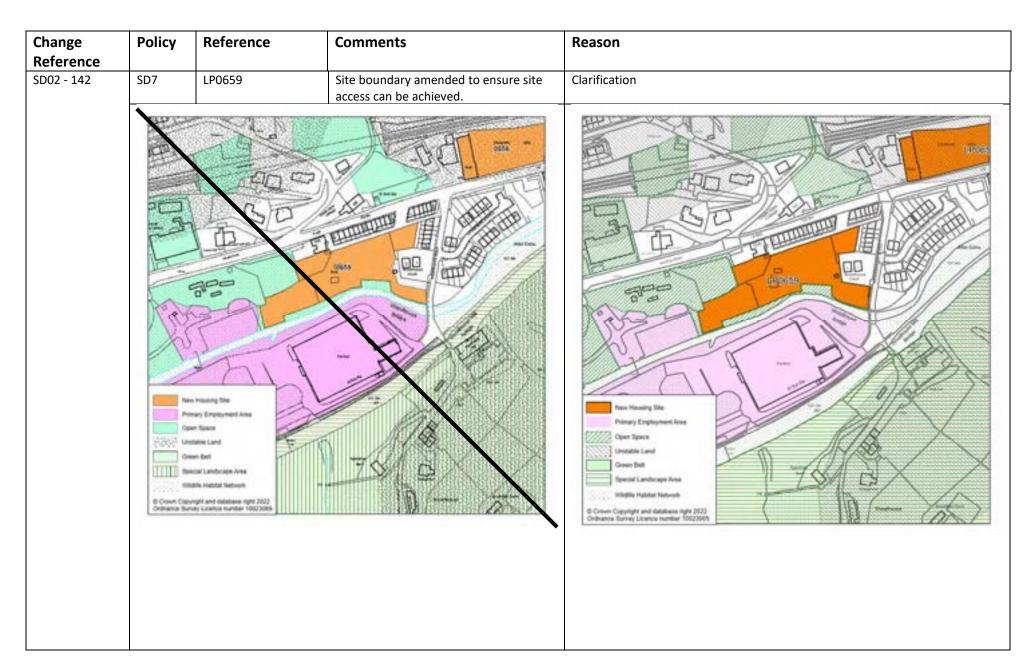
Change	Policy	Reference	Comments	Reason
Reference				
SD02 - 138	GN6 – Open Space	14-12 Sports and/or Recreation Ground. Sports pitches Cricket Ground adjacent to Blackwall Lane, Sowerby Bridge	Inclusion of full sports pitch in open space designation.	Update
	Oper Spens St.			Committee to the content of the cont

Change Reference	Policy	Reference	Comments	Reason
SD02 - 139	WA6	WEX10	To show the location of existing waste sites on the Policies Map	Update
				Crewr float  Channel

## 9. Todmorden Local Plan Area

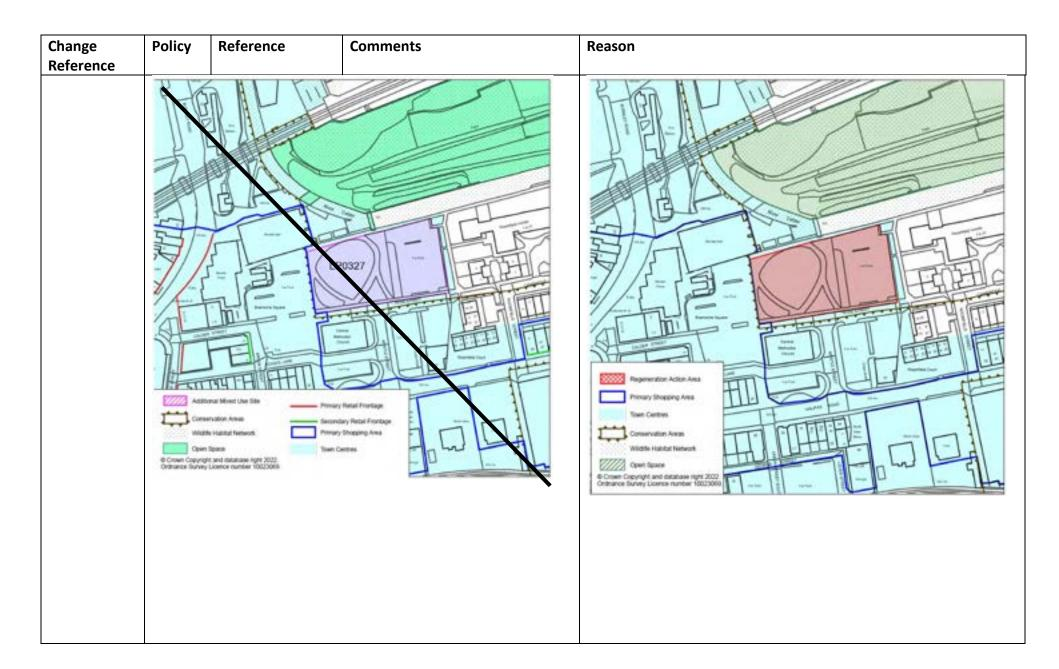




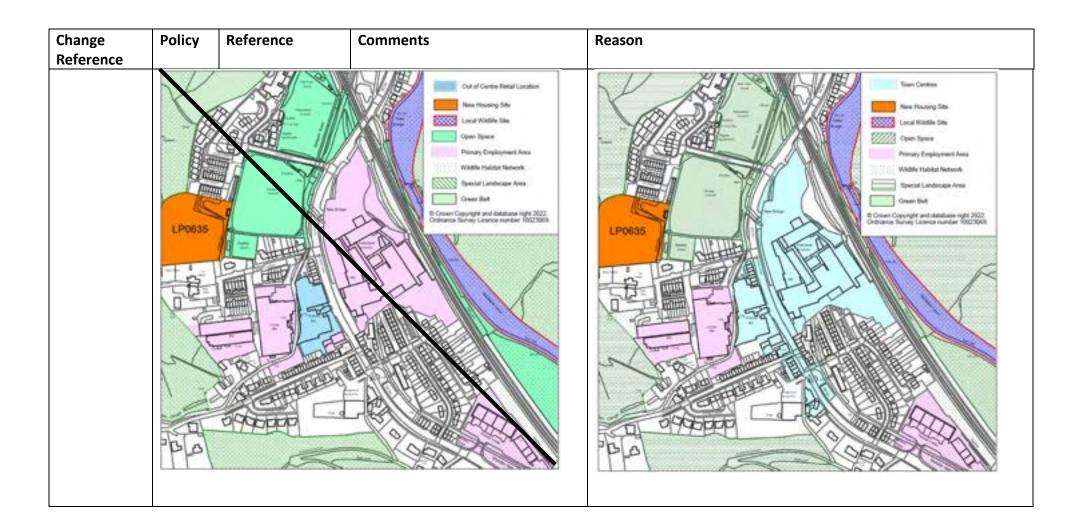


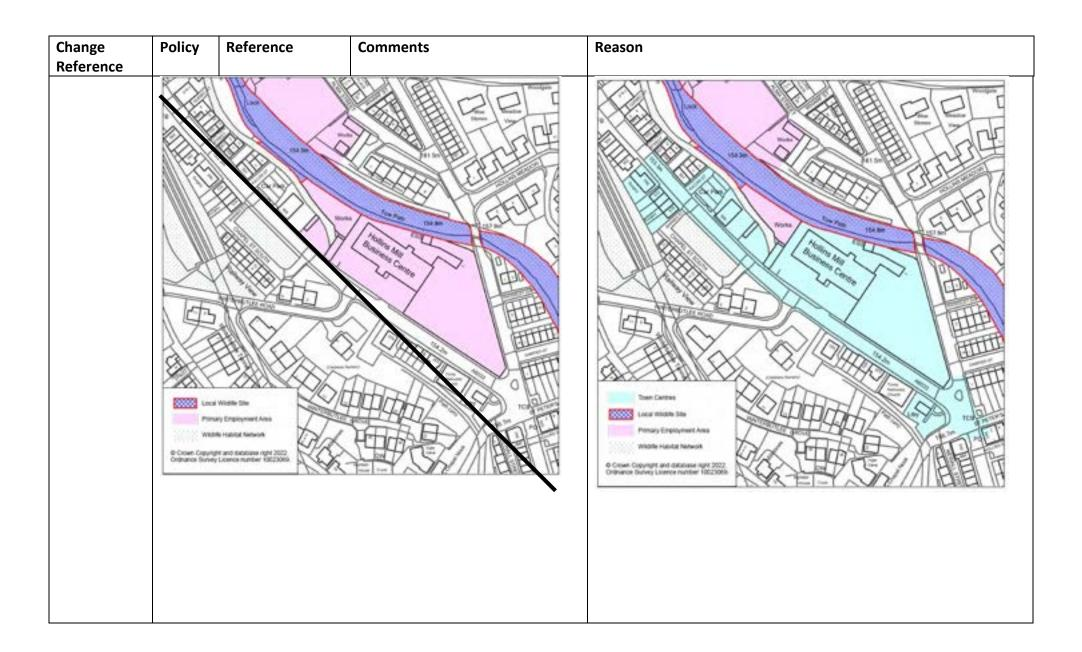
Change Reference	Policy	Reference	Comments	Reason
SD02 - 143	SD7	LP0901	Proposed allocation is deleted from the Plan	This site has been removed from the Plan, to avoid harm to the character and appearance of this part of Stansfield Hall Road, and to avoid loss of open space provision. See the Inspector's Post Hearings Letter -INS28
	GN6	T4-08 (larger area) T4-31 (play area)	Reinstatement of Open Space.	The housing allocation has been removed from the Plan. The site reverts to an Open Space designation.
	Cpe	Handing Sile  - Handing Sile  - Space  - Space	LPNO1	New Housing Dis  Open Toxon Victorie Hatchard Nervoria  0 Chronic Copyright and decisions routiver (Victoria)  Open Toxon Open Toxon Victoria Hatchard Nervoria
SD02 - 144	SD7	LP1637	Proposed allocation is deleted from the Plan.	This site has been removed from the Local Plan as it is undeliverable in terms of site access. See the Council's Hearing Statement HS21.1.

Change Reference	Policy	Reference	Comments	Reason
Reference	GN6	T4-10	Reinstatement of Open Space	The housing allocation has been removed from the Plan. The site reverts to an Open Space designation
	West Cope	Contract  Contra	LP1637	Open Space designation.    Contract   Contra
SD02 - 145	SD6a	RAA02	Addition of RAA02 to the Policies Map	To ensure clarity and effectiveness in the application of Policy SD6a.



Change	Policy	Reference	Comments	Reason
Reference				
SD02 - 146	RT1	Retail Hierarchy	Addition of Walsden (& Bottoms) Local Centre to the Policies Map.	To ensure the effectiveness of the application of the suite of Retailing and Town Centre policies.
	EE1	Primary Employment Area	2.27ha of PEA has been removed from Walsden (and Bottoms) Local Centre at Gordon Riggs Garden Centre, and 0.68ha of PEA has been removed from Walsden (and Bottoms) Local Centre at Hollins Mill Business Centre. These are consequential changes arising from adding the Local Centre boundary to the Policies Map.	To ensure the effectiveness of the application of Policy EE1





Change Reference	Policy	Reference	Comments	Reason
SD02 - 147	RT2	Shopping Frontages	Removal of the Primary and Secondary Frontages designation in Todmorden Town Centre.	As a consequence of Main Modification to Policy RT2.
			Primary Into A Francage  Becomiliary flexibility resistant  Of Crown Company and Additions right Into Colmance Burrey License number 195027000	Princery Resid Frentiage Discondry Resid Frentiage Discondry Resid Frentiage Trans Contres  6 Cover Conjugit and Globbase right 2022 Distance Streng Lorde Russian 1922 Distance Streng Lorde R

Change Reference	Policy	Reference	Comments	Reason
SD02 - 148	GN6 – Open Space	T5-13 Former School Grounds Birks Court, Walsder	Removal of Open Space site T5-13 as site is built out.	Update
	© Cream Co	TCSI Care years and a second an	Hambury  Free  Fre	TCM STATE OF THE S

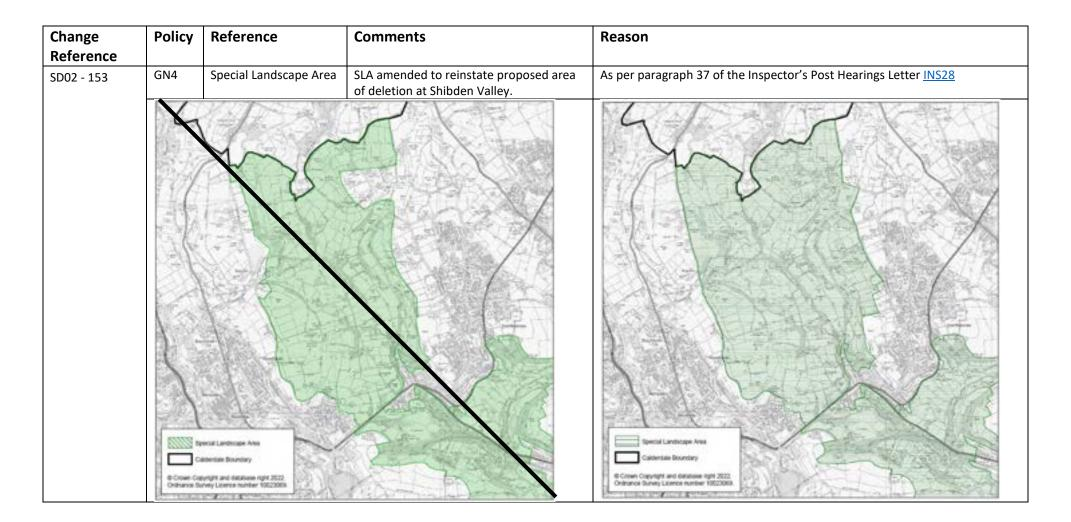
Change Reference	Policy	Reference	Comments	Reason
SD02 - 149	GN3 Natural Environ ment (Local Wildlife Site)	Wittonstall End Farm	New LWS designated on 13 <sup>th</sup> December 2018.	Update
				Loried Wilhalthe Side Modification  Loried Wilhalthe Side Modification  Copyright and Statislaser right 2022 Ordinated Society Libraries Involve (1923)

Change	Policy	Reference	Comments	Reason
Reference SD02 - 150	GN3 Natural Environ ment (Local Wildlife Site)	West Hey Head Farm meadows	New LWS designated on 9th May 2019.	Update
				Local INMAN She Madikudun  Local TIMAN She Madikudun  Local TIMAN She Madikudun  Commun Sherrey Lisania number 10023016

Change Reference	Policy	Reference	Comments	Reason
SD02 - 151	GN3 Natural Environ ment (Local Wildlife Site)	Warland Marsh	New LWS designated on 12th March 2020.	Update
				Lucial Widelity Sites Munification  (6 Cycles Cognifyld and distributes right) 2023 Orderen Sorrey Lizesta number 1902300

Change Reference	Policy	Reference	Comments	Reason
SD02 - 152	WA2	W1	Proposed Waste Allocations	Update
	WA6	WEX15	To show the location of existing waste sites on the Policies Map	Update
	Art School Coo	opoced Weeth Site cal Gentlepus Sites as Around Todorochen word Landscape Area stitle Habital Network propriate Boundary yoght and detabase right 2022 hee; Usence number 1902/2088		Prognosed Waster Siles Ensting Waster Siles Lines Geological Siles Lines Geological Siles Area Annual Todinovide Stipe Island Lambridge Area Wideling Highest Medical Reductor  60 Connection Siles Si

## 10. Changes to Designations that cover more than one Local Plan Area



Change	Policy	Reference	Comments	Reason
Reference				
SD02 - 154	GB1 - Green Belt	Green Belt	Maps detailed in documents CC48.1 and CC48.2 in the Calderdale Local Plan Examination Library.	See Schedule of PHN3 Question 1: Minor Boundary Changes to Green Belt document in the Examination Library. Various representations regarding removal of GB Islands, strips around district. This has been actioned through the various Green Belt clean up exercises carried out by the Council with all changes detailed and justified in the following documents:  • CC48.1 – Further Changes to Schedule of Minor Boundary Changes to Green Belt;  • CC48.2 – Further Changes to Schedule of Minor Boundary Changes to Green Belt May 2022.
SD02 - 155	GB1 - Green Belt	Green Belt	Maps detailed in documents CC48.1 and CC48.2 in the Calderdale Local Plan Examination Library.	Further Green Belt clean up exercise carried out in light of site allocation boundary changes and allocations not being taken forward in the Local Plan. Green Belt changes are detailed and justified in the following documents:  • CC48.1 – Further Changes to Schedule of Minor Boundary Changes to Green Belt*;  • CC48.2 – Further Changes to Schedule of Minor Boundary Changes to Green Belt May 2022.  *Green Belt deletions GBDMIQ4, GBDMIQ5 & GBDMIQ6 in CC48.1 are no longer proposed due to changes to the site boundary of LP0177 - Land adjacent Ellistones Place, Saddleworth Road, Greetland, Elland.

Change Reference	Policy	Reference	Comments	Reason
SD02 - 156	CC6	Key: Wind Energy Areas	Amend the key of the Policies Map as follows:	Clarification
			Wind Energy Areas - Small Turbines (maximum height 59 metres to blade tip) Wind Energy Areas - Very Small Turbines (maximum height 24 metres to blade tip)	

Change Reference	Policy	Reference	Comments	Reason
SD02 - 157	IM3	Safeguarding Disused Railway Lines		Update
	OChian Copyright on Chinave Bullety Like	ateasy Formation		Ottoward Radway Farmation  O Crown Copyright and distalases right (2022, Ontoward Burway License number 10022000).